
Town of Whitecourt





Schedule 'A' Bylaw 1506 September 2015

Amendment 1506-1:	January 25, 2016 - Amended Section 1.8.1 by adding "Work & SafetyApparel"
	definition and amending Retail - General, Retail-Hilltop Commercial and Equipment Sales, Rental and Repair definitions to include "work and safety apparel".
Amendment 1506-2:	April 25, 2016 - Amend the Land Use District Map of Bylaw 1506 by rezoning
	approximately 2.8 acres within the NW 1/4 Sec. 59-11-W5M, (Lot 11PUL, Block 4, Plan 052-4967) from U-S (Urban Services) to M-1 (Service Industrial).
Amendment 1506-3:	December 19, 2016 - Amended to add Section 10.26A D-C1 "Direct Control -1 - the
	Meadows Manufactured Home Park" and to amend Table 10.2.1 - the Land Use District Map of Bylaw 1506 by changing the land use designation for the lands located at Units A & B, Plan 132 2740 and Units 1 - 29 inclusive, Plan 132 2740 colloquially known as The Meadows" from R-MHP to D-C1 The Meadows Manufactured Home Park.
Amendment 1506-4:	September 25, 2017 – Amended to add Section 10-28 "DPO – Downtown Parking
	Overlay District" and to amend Table 10.2.1 – the Land Use District Map of Bylaw No. 1506 by adding the "DPO – Downtown Parking Overlay District".
Amendment 1506-5:	July 23, 2018 – Amended Section 1.8.1 by adding "cannabis" to the definition of
	Retail – General and Retail – Hilltop Commercial.
Amendment 1506-6:	November 26, 2018 – Amended Land Use District Map by changing property located at Lot 15, Block 20, Plan 882 1758 (1803 55 Avenue) from R-1C Low Density Residential to R-3 Medium Density Residential. Added Corporate Head Office to C-3 Land Use District as Discretionary Use.
Amendment 1506-8:	July 20, 2020 – Amended Section 10.22 M-3 Business Industrial to add "Funeral Home" as a Discretionary Use in the District.
Amendment 1506-9:	May 25, 2021 – Delete in its entirety Section 8.5.1 (d).
	Delete Section 10.28.1 and replace with: 10.28.1 This overlay district encompasses the Downtown "Core" area in which businesses and property owners are responsible to determine their own on-site parking requirements and ensure their parking needs are addressed.
	Delete Section 10.28.2 and replace with: 10.28.3 Provision of on-site public parking is not required in this district and there shall be no minimum off-street parking requirements for any use within this area.
	Delete Section 10.28.3 and replace with: 10.28.3 Development Regulations This is an overlay district, where all the development regulations of the principal designations including all pertinent provisions and regulations of the Land Use Bylaw apply; as well as the following:
	Delete Section 10.28.4 and replace with: 10.28.4 Section 8.4.2, Table 8.4.1, Section 8.5.1, and Section 8.5.2 do not apply to any uses in this district.
	Sections 10.28.5, 10.28.6, and 10.28.7 of the DPO – Downtown Parking Overlay District be deleted in their entirety.
	Delete Section 10.28.8 and replace with: 10.28.8 The design of any on-site parking areas shall conform to Section 8.2, 8.3, 8.6, 8.7, 8.8, 8.9, and 8.10, but can be altered where the Development Authority considers that the situation warrant variance of the standard design.
	Section 10.28.9 7 of the DPO – Downtown Parking Overlay District be deleted in their entirety.

TOWN OF WHITECOURT

Amendment 1506-10	June 4, 2021 - Amend the Land Use District Map of Bylaw 1506 by rezoning
	approximately 9.43 acres within the Block D, Plan 5045NY from C-2 (Service Commercial) to D-C (Direct Control).
Amendment 1506-11	September 27, 2022 - Amend the Land Use District Map of Bylaw 1506 by rezoning
	5012 Caxton Street West from M-2 (Heavy Industrial) to M-1 (Service Industrial).
Amendment 1506-12	November 28, 2022 – Amend the Land Use District Map of Bylaw 1506 by rezoning
	approximately 2 hectares along 48 Avenue from C-3 (Highway Commercial), to M-4 Highway Industrial
	Add Section 10.22A M-4 Highway Industrial

TABLE OF CONTENTS

1 G	eneral Conditions	1
1.1	Title	1
1.2	Purpose	1
1.3	Application	1
1.4	Other Legislative & Bylaw Requirements	1
1.5	Transitional Provisions	1
1.6	Establishment of General Conditions	1
1.7	Interpretation	2
1.8	Definitions	3
2 D	evelopment Control Agencies	21
2.1	Development Officer	21
2.2	Municipal Planning Commission	21
2.3	Subdivision & Development Appeal Board	21
3 D	evelopment Permits, Rules & Procedures	22
3.1	Control of Development	
3.2	Permit Fees	22
3.3	Where a Permit is Not Required	22
3.4	Conforming and Non-Conforming Uses and Buildings	23
3.5	Application for Development Permit	23
3.6	Development Authority Discretion	25
3.7	Notice of Proposed Development	27
3.8	Notice of Decision	
3.9	Effective Date of Permit	
3.10	Validity of Development Permit	28
3.11	Refusals	
3.12	Subsequent Applications	
3.13	Suspension or Cancellation of Development Permits	29
3.14	Transfers	29
3.15	Developer's Responsibility	
4 Aj	ppeals and Amendments	
4.1	Grounds for Appeals	

	4.2	Procedure for Appeals	31
	4.3	Hearing and Decision	32
	4.4	Court of Appeal	33
	4.5	Land Use Bylaw Amendment	33
5	5 Enf	orcement, Penalties & Fines	37
	5.1	Contravention	37
	5.2	Prohibitions	37
	5.3	Right of Entry	37
	5.4	Warning Notices	37
	5.5	Violation Tags	38
	5.6	Appeal to Stop Orders	39
	5.7	Enforcement of Stop Orders	39
	5.8	Offences and Penalties	39
6	Site	e Provisions	40
	6.1	Establishment of Site Provisions	40
	6.2	Access to Buildings and Utilities	40
	6.3	Building Height	41
	6.4	Corner and Double Fronting Sites	41
	6.5	Design, Character and Appearance of Buildings	41
	6.6	Dwelling Units on a Parcel	43
	6.7	Excavation, Stripping and Grading	43
	6.8	Fences and Hedges	44
	6.9	Lands Subject to Flooding or Near Slopes	45
	6.10	Landscaping and Site Grading	46
	6.11	Objectionable Items in Yards	49
	6.12	On-Site and Off-Site Services and Improvements	49
	6.13	Pollution Control	50
	6.14	Projections Over Yard	50
	6.15	Public Utility Buildings and Easements	51
	6.16	Relocation of Buildings	51
	6.17	Zero Side Yard Developments	51
7	' Spe	ecial Land Use Provisions	53
	7.1	Establishment of Special Land Use Provisions	53
	7.2	Accessory Buildings and Structures	53

7.3	Assessment of Risk for Industrial and Commercial Activities	54
7.4	Day Care, Family Care and Assisted Living Facilities	55
7.5	Drive-Through Businesses	55
7.6	Gas Bars, Service Stations and Bulk Fuel Stations	56
7.7	Home Occupations	57
7.8	Home Offices	57
7.9	Multiple Family Dwelling Developments	
7.10	Secondary Suites	59
7.11	Security Suites	60
7.12	Private Swimming Pools and Hot Tubs	60
8 Pa	arking Regulations	62
8.1	Establishment of Parking and Loading Standards	62
8.2	Off-Street Parking and Development Regulations	62
8.3	Minimum Parking Facility Dimensions	63
8.4	Number of Off-Street Parking Stalls Required	63
8.5	Shared Parking Facilities	66
8.6	Off-Street Loading	66
8.7	Vehicle Oriented Uses	67
8.8	Bicycle Parking	68
8.9	Curb Cuts	69
8.10	Limited Access to Roads	69
9 Si	ign Provisions	70
9.1	Establishment of Sign Provisions	
9.2	Definitions	
9.3	Signs Exempt From Requiring a Development Permit	71
9.4	Development Permit Application for a Sign	
9.5	General Sign Regulations	73
9.6	A-Board Signs	74
9.7	Banner Signs	74
9.8	Billboard Signs	74
9.9	Canopy Signs	75
9.10	Digital Displays	75
9.11	Entrance Feature Signs	75
9.12	Fascia Signs	
9.13	Freestanding Signs	76

9.14	Illumination of Signs	76
9.15	Inflatable Signs	77
9.16	Portable Signs	77
9.17	Portable Signs, Off-Site	77
9.18	Projecting Signs	77
9.19	Roof Signs	
9.20	Temporary Signs	
10 Dis	tricts and District Regulations	79
10.1	Establishment of Districts and District Regulations	
10.2	Land Use Districts	
10.3	Land Use District Map	80
10.4	'R-1A' Low Density Residential	81
10.5	'R-1B' Low Density Residential	83
10.6	'R-1C' Low Density Residential	85
10.7	'R-ER' Estate Residential	
10.8	'R-2' Duplex Residential	
10.9	'R-3' Medium Density Residential	91
10.10	'R-4' High Density Residential	93
10.11	'R-MHS' Manufactured home/Site Built	95
10.12	'R-MHP' Residential manufactured home park	
10.13	'C-1' Core Commercial - Downtown	
10.14	'C-2' Service Commercial	
10.15	'C-3' Highway Commercial	
10.16	'C-4' Neighbourhood Commercial	
10.17	'C-5' Main Street - Downtown	
10.18	'C-6' Mixed Use Residential – Downtown	
10.19	'C-7' Hilltop Commercial	
10.20	'M-1' Service Industrial	
10.21	'M-2' Heavy Industrial	
10.22	'M-3' Business Industrial	
10.22A	A 'M-4' Highway Industrial	
10.23	'P-1' Parks and Recreation	
10.24	'UD-F' Future Urban Development	
10.25	'U-S' Urban Services	
10.26	'D-C' Direct Control	

	10.26A 'D-C1' Direct Control The Meadows Manufactured Home Park
	10.27 'EC' Environmental Constraints Overlay
	10.28 'DPO Downtown Parking Overlay District
	11 Adoption and Repeal
_	• •
	11.1 Repeal of Existing Controls

1 GENERAL CONDITIONS

1.1 TITLE

1.1.1 This Bylaw is entitled the "Whitecourt Land Use Bylaw".

1.2 PURPOSE

- 1.2.1 The purpose of this Bylaw is to regulate and control the use and development of land and buildings within Whitecourt, and to achieve the orderly and economic development of land, and for that purpose, amongst other things:
 - a) To divide Whitecourt into Districts;
 - b) To prescribe and regulate for each District the purpose for which land and buildings may be used;
 - c) To establish a method of making decisions on applications for development permits including the issuing of development permits;
 - d) To prescribe a procedure to notify owners of land likely to be affected by the issuance of a development permit; and
 - e) To establish the number of dwelling units permitted on a lot.

1.3 APPLICATION

1.3.1 The provisions of this Bylaw apply to all lands and buildings within the boundaries of Whitecourt.

1.4 OTHER LEGISLATIVE & BYLAW REQUIREMENTS

- 1.4.1 Nothing in this Bylaw affects the duty or obligation of a person to obtain a development permit as required by this Bylaw, or to obtain any other permit, license or other authorization required by any Bylaw, Act or any regulation pursuant to those Acts.
- 1.4.2 In addition to the requirements of this Bylaw, an applicant must comply with all federal, provincial and municipal legislation.

1.5 TRANSITIONAL PROVISIONS

1.5.1 An application for a development permit which is received in its complete and final form prior to the effective date of this Bylaw shall be processed, and any permit issued shall be in accordance with Bylaw #1429 and the amendments thereto.

1.6 ESTABLISHMENT OF GENERAL CONDITIONS

1.6.1 General conditions shall be set forth in this Section, and the same may be amended in the similar manner as any other part or section of this Bylaw.

1.7 INTERPRETATION

- 1.7.1 Notwithstanding the meanings listed in Section 1.8, the Act takes precedence in a case of dispute on the meanings of all words or clauses.
- 1.7.2 Where used in this Bylaw, the words "shall" and "must" require mandatory compliance except where a variance has been granted pursuant to the Act or this Bylaw.
- 1.7.3 Any Direct Control Districts that were in effect immediately prior to the effective date are hereby deemed to continue in full force and effect.
- 1.7.4 Unless there is an explicit statement to the contrary in a Direct Control District any reference in a Direct Control District to a Land Use Bylaw shall be deemed to be a reference to the Land Use Bylaw that was in effect at the time of the creation of the Direct Control District.

1.8 DEFINITIONS

1.8.1 In this Bylaw:

"A-BOARD SIGN" - See S. 9.2.1

"ABUTTING" means immediately contiguous to or physically touching, and when used with respect to a lot or site, means that the lot or site physically touches upon another lot, site, or piece of land, and shares a property line or boundary line with it.

"ACCESSORY BUILDING" means a building separate and subordinate to the principal building, the use of which is incidental to that of the principal building and is located on the same parcel of land.

"ACCESSORY USE" means a use customarily incidental and subordinate to the principal use of a site and is located on the same parcel of land as the principal use.

"ACT" means, unless otherwise described, the Municipal Government Act 2000 and amendments thereto and the regulations passed pursuant thereto.

"AGRICULTURE, GENERAL" means the farming and cultivation of land, but does not include such agricultural pursuits as feed lots, or fur farms.

"AISLE" means that portion of a parking lot or structure that accommodates the circulation of vehicles.

"AMENITY" means an aesthetic or other physical characteristic or facility that enhances the desirability of an environment. Amenity may include recreational or cultural facilities, a unified building design, views, landscaping, tree preservation or generally attractive site design.

"AMENITY AREA" means an area which shall be provided subject to the regulations of this Bylaw and which must be developed for the active or passive recreation and enjoyment of the occupants of a development. Such area may be for either private or communal use and may be under either individual or common ownership.

"ANIMAL BREEDING AND BOARDING" means facilities for 4 (four) or more animals for the purposes of breeding or temporary boarding.

"APARTMENT" means a residential building consisting of three or more dwelling units when two or more units share a common building entrance.

"ASSISTED LIVING FACILITY" means a facility where meals, lodging and continuing nursing care are provided for compensation. This use includes nursing homes, retirement homes and medical receiving homes. Typical developments may include a community health centre, accommodations for the overnight care of patients, eating establishments, offices and any other uses which are accessory to the principal use.

"AUCTIONEERING ESTABLISHMENT" means a development intended for the auctioning of goods and equipment, including Temporary Storage of such goods and equipment.

"AUTOMOTIVE VEHICLE REPAIR AND SERVICE" means development for the repair, painting and servicing of motor vehicles for retail sale, installation, servicing or machining of automotive parts and accessories or auto detailing or drive-through vehicle repair and servicing facilities. This use includes alignment, muffler, automotive glass, transmission repair and vehicle upholstery shops, tire stores, damaged motor vehicle appraisal services, car wash and vehicle towing services. "AUTOMOTIVE VEHICLE SALES AND RENTAL" means a development used for the retail sale, lease and/or rental of new or used motor and recreational vehicles and may include incidental repair and maintenance services and sales of parts and dispensing of motor fuel to vehicles owned or rented by the vehicle sales and rental service as accessory uses.

"AVERAGE FINISHED GRADE" means for the purposes of measuring building height, the arithmetic mean of the elevations of the finished grade at two outermost corners of a wall on the respective side of a building.

"BALCONY" means a platform, attached to and projecting from the face of a building with or without a supporting structure above the first storey, normally surrounded by a balustrade or railing and used as a porch or sundeck with access only from within the building.

"BANNER SIGN" – See S. 9.2.1"BASEMENT" means that portion of a building that is located wholly or partially below grade, the ceiling of which does not extend more than 0.9m above grade.

"BED & BREAKFAST" means an establishment where overnight accommodation is provided in a residential home for a fee, with length of stay not to exceed two (2) weeks, and meals are provided for the guest(s). Bed and breakfasts are divided into two categories: (a) Minor - providing no more than one (1) bedroom for the purposes of paying guests within the home; and (b) Major - providing more than one (1) bedroom up to three (3) bedrooms, for the purposes of paying guests within the home.

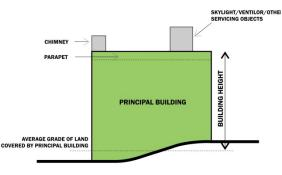
"BILLBOARD SIGN" - See S. 9.2.1

"BOARDING OR LODGING HOUSE" means a development where the primary use is to provide lodging or sleeping accommodation, with or without meals, for remuneration for four or more people. Typical uses include student residences and crew housing.

"BOULEVARD" means: (a) that portion of the right-of-way of a public roadway lying between the curb line of the carriageway and the abutting fronting property line, excepting that portion occupied by a sidewalk; or (b) where there is no curb, that portion of the right-of-way lying between the edge of the carriageway ordinarily used by vehicles and the abutting fronting property line, excepting that portion occupied by a sidewalk.

"BUILDING" includes anything constructed or placed on, in, over or under land but does not include a highway or public roadway or a bridge forming part of a highway or public roadway.

"BUILDING HEIGHT" means the vertical distance between the average finished grade and the highest point of a building; excluding elevator housing, mechanical skylights, steeple, chimney, smoke stack, firewall, parapet wall, flagpole or similar device not structurally essential to the building.





"BULK FUEL AND CHEMICAL STORAGE AND DISTRIBUTION" means a development where refined or crude oil, fuel, or liquid or solid chemical is stored outdoors, and includes the storage of dangerous/hazardous substances, as defined by the Dangerous Goods Transportation and Handling Act. The development may include facilities for cleaning, blending or packaging of bulk oil, fuel or chemicals, but does not include manufacture of any of these products.

"CAMPGROUND" means a development for the purpose of providing accommodation for recreational vehicles or tents, for a period not exceeding sixty (60) days.

"CANOPY" means a projection extending from the outside wall of a building normally for the purpose of shielding a part of the building from the sun.

"CANOPY SIGN" " - See S. 9.2.1

"CARPORT" means a roofed structure used for storing or parking of not more than two private vehicles which has not less than 40% of its total perimeter open and unobstructed.

"CAR WASH ESTABLISHMENT" means a building used for the purpose of washing motor vehicles.

"CEMETERY" means development of a parcel of land primarily as landscaped open space for the entombment of deceased persons, and may include the following accessory developments: crematoria, columbaria, and mausoleums. Typical uses include memorial parks, burial grounds and gardens of remembrance.

"CHATTEL" means a moveable item of personal property.

"CLUSTER HOUSING" means a group of dwellings, detached or attached, located on a single parcel with shared yard and parking provisions.

"COLLECTOR" means a roadway so designated in a statutory plan, and constructed to the municipal standards of the day.

"COMMERCIAL SCHOOL" means development used for classroom oriented training and instruction in a specific trade, skill or service for the financial gain of the individual or company owning the school. Typical uses include secretarial, business, hairdressing, beauty, culture and dance or music schools. The use class does not include industrial training facilities.

"COMMERCIAL SCHOOL, INDUSTRIAL" means a development for training in an industrial trade, skill or services for the financial gain of the individual or company owning the school. Typical uses include industrial training schools that require use of heavy equipment, machinery and large vehicle parking areas for their training facility.

"CONDOMINIUM" means a building or lot containing bare land units or other units as defined in the Condominium Property Act.

"CONTRACTOR, GENERAL" means a development used for commercial and industrial service support and construction. Typical uses include oilfield support services, laboratories, cleaning and maintenance contractors, building construction, surveying, landscaping, concrete, electrical, excavation, drilling, heating, plumbing, paving, road construction, sewer, or similar services of a construction nature which require on-site storage space for materials, mobile equipment or vehicles normally associated with the contractor service. Any sales, display, office or technical support service areas shall be accessory to the principal general contractor use.

"CONTRACTOR, LIMITED" means a development used for the provision of electrical, plumbing, heating, painting, catering and other contractor services, and the accessory sales of goods normally associated with the contractor services where all materials are kept within an enclosed building, and no fleet storage of more than four vehicles or pieces of mobile equipment.

"CORNER" means the intersection of any two property lines of a site.

"CORNER SITE" means a site at the intersection of two abutting streets provided that the intersection of the two streets is less than 135 degrees. A site abutting upon a curved street or streets shall be considered a corner site if the arc of the inside boundary of the street is less than 45.0m in radius over an angle of more than 135 degrees.

"CORPORATE HEAD OFFICE" means a development primarily used for the provision of corporate management, and associated administrative, consulting, and financial services, pertaining to an industrial or commercial use.

"COUNCIL" means the Council of the Town of Whitecourt.

"CREMATORIUM" means a building or mortuary where corpses are cremated.

"CUL-DE-SAC" means a public road, as defined in this Bylaw, that "dead ends" or terminates at one end resulting in public road access to and public road egress from an area occurring or being located at the same point.

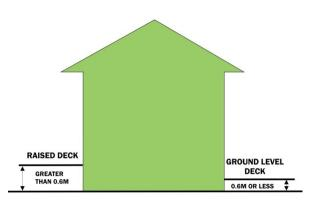
"CURB CUT" means the lowering of a curb, sidewalk or boulevard to provide vehicular or pedestrian access to a lot or roadway.

"DANGEROUS OR HAZARDOUS GOODS" means a product, substance or organism listed in the Dangerous Goods Transportation and Handling Act.

"DAY CARE FACILITY" means a facility and program for the provision of care, maintenance and supervision for four or more children under the age of 15 years, by a person other than one related by blood or marriage, for periods of more than three but less than 24 consecutive hours, other than institutions operated by or under the authority of the Province.

"DECK, GROUND LEVEL" means an unenclosed amenity area of concrete, brick, wood or other material that is constructed at grade or attached to a dwelling. The overall height (H) of a ground-level deck shall be 0.6m or less measured from finished grade to the upper surface, as illustrated in Figure 1.8.2.

"DECK, RAISED" means an unenclosed amenity area, of wood frame or other construction, which may be attached to a dwelling. The overall height (H) of a raised deck is greater than 0.6m measured from finished grade to the upper surface of the supporting structure, as illustrated in Figure 1.8.2.





"DENSITY" means the average number of persons, families or dwelling units per unit of area.

"DEVELOPER" means an owner, agent or any person, firm or company responsible for a development.

"DEVELOPMENT" means (a) an excavation or stockpile and the creation of either of them; or (b) a building or an addition to, or replacement or repair of a building and the construction or placing in, on, over or under land of any of them; or (c) a change of use of land or a building or an act done in relation to land or a building that results in or is likely to result in a change in the use of the land or building; or

(d) a change of use of land or a building or an act done in relation to land or a building that results in or is likely to result in a change in the intensity of use of the land or building.

"DEVELOPMENT AUTHORITY" means: (a) a person appointed as a Development Officer; or (b) the Municipal Planning Commission; or (c) Council.

"DEVELOPMENT OFFICER" means the Town's official responsible for receiving, considering and deciding on applications for development, and such other duties as specified under this Bylaw.

"DEVELOPMENT PERMIT" means a document permitting a specified development and includes, where applicable, a plan or drawing or a set of plans or drawings, specifications or other documents. This permit is separate and distinct from a building permit.

"DIGITAL DISPLAY" " - See S. 9.2.1

"DISCONTINUED" means the time at which, in the opinion of the Development Authority, substantial construction activity, a non-conforming use, or conforming use has ceased.

"DISCRETIONARY USE" means a use of land or buildings provided for in this Bylaw for which a development permit may be granted by the Municipal Planning Commission.

"DOUBLE FRONTING SITE" means a site which abuts two public streets (except lanes as defined in the Highway Traffic Act, 2000) which are parallel or nearly parallel where abutting the site. It may also refer to a corner lot which has site frontage onto two (2) public roads, as shown in Figure 1.8.3.

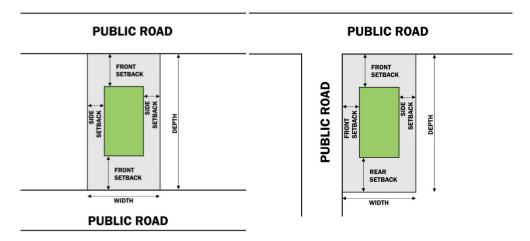


Figure 1.8.3 Double Fronting Sites

"DRIVE-THROUGH BUSINESS" means an establishment, which services customers travelling in motor vehicles driven onto the site where such business is carried on, where the customer normally remains in the vehicle for service.

"DRIVEWAY" means a private road that provides vehicle access from an individual lot or site to a public road.

"DUPLEX" means a dwelling containing two dwelling units and either sharing one common wall in the case of side-by-side units, or having the dwelling area of one located above the dwelling area of the other in the case of vertical units, each with a private entry.

"DWELLING, PERMANENT" means any building or structure used exclusively for human habitation and which is supported on a permanent foundation or base extending below ground level and includes multiple dwellings, apartments, lodging and boarding houses.

"DWELLING, TEMPORARY" see TEMPORARY BUILDING.

"DWELLING UNIT" means a complete building or self-contained portion of a building, set or suite of rooms for the use of one or more individuals living as a single housekeeping unit, containing sleeping, cooking and separated or shared toilet facilities intended as a permanent or semi-permanent residence not separated from direct access to the outside by another separate or self-contained set or suite of rooms.

"EASEMENT" means a right to use land, generally for access to other property or for a public utility.

"EATING AND DRINKING ESTABLISHMENT" means a development where prepared food and beverages are offered for sale to the public for consumption on the premises and where live entertainment may be offered. This use includes the following and such similar uses: restaurants, lounges, bars, and fast food outlets.

"EMERGENCY SERVICES FACILITY" means a development which is required for the public protection of persons and property from injury, harm or damage together with the incidental storage of equipment and vehicles, which is necessary for the provision of emergency services. An emergency services facility may include provisions for overnight accommodation as an accessory use. Typical uses include police stations, fire stations, Emergency Medical Services, and ancillary training facilities.

"ENTRANCE FEATURE SIGN" - See S. 9.2.1

"ENVIRONMENTALLY SENSITIVE AREA" means those lands which because of their environmental sensitivity cannot withstand intensive uses. Without restricting the generality of the foregoing, this shall include steep slopes, unstable soils, certain wildlife habitat and wetlands, and lands which are unique natural environments.

"EQUIPMENT SALES, RENTAL AND REPAIR" means a development used for the sales, rental and repair of industrial/construction tools/parts/light equipment, automotive parts and accessories, appliances, office machines, furniture, home appliances, or similar items, such as work and safety apparel, but does not include the rental or repair of motor vehicles or industrial equipment. Bylaw 1506-1 1/25/16

"EXTENSIVE RECREATION" means uses which take advantage of natural physical features and to provide for non-facility oriented recreational activities such as golf, boating, hunting, trail riding, snowmobiling, hiking, skiing, rustic camping and similar uses.

"EXCAVATION" means any breaking of ground, except common household gardening and ground care.

"EXPLOSIVES MANUFACTURING AND STORAGE" means development that provides the manufacturing and/or storage of explosives. This development can be a fixed site for the manufacture of blasting explosives, ammunition or fireworks, etc., or, in the case of bulk explosives, it can be the base of operations with the facilities necessary to clean, decontaminate and repair vehicles that support satellite sites, customer sites, and temporary factories from which trials and demonstrations may be conducted and where the manufacture of the product occurs.

"FAMILY CARE FACILITY" means a facility which provides resident service in a private residence to six or fewer individuals who are not related to the resident household. These individuals shall be handicapped, aged, disabled, or in need of supervision, on a temporary or long-term basis, in accordance with their individual needs. This use includes the following and such similar uses as: foster or boarding homes for children, group homes, and family homes. This use does not include such uses as open custody young offender facilities or psychiatric care facilities.

"FASCIA SIGN" " - See S. 9.2.1

"FENCE" means a physical barrier constructed for the purposes of limiting intrusion, sound abatement, and to prevent unauthorized access.

"FIXTURE" means building material securely, and usually permanently, attached or appended to a building.

"FLEET SERVICE" means a development using a fleet of vehicles for the delivery of people, goods, or services, where such vehicles are not available for sale or long-term lease. This includes, taxi services, bus lines, messenger and courier services, but does not include moving or cartage firms involving trucks with a gross vehicle weight of more than 3,000 kg.

"FLOOD FRINGE" means the portion of the flood hazard area outside of the floodway. Water in the flood fringe is generally shallower and flows more slowly than in the floodway. New development in the flood fringe may be permitted in some communities and should be flood-proofed.

"FLOODWAY" means the portion of the flood hazard area where flows are deepest, fastest and most destructive. The floodway typically includes the main channel of a stream and a portion of the adjacent overbank area.

"FLOOR AREA" means the greatest horizontal area of a building above grade within the outside surface of exterior walls, or within the glass line of exterior walls and the centre-line of fire walls, but not including the floor areas of basements, attached garages, sheds, open porches or breezeways.

"FOUNDATION" means the lower portion of a building, usually concrete, masonry or preserved wood, and includes the footings which transfer the weight of and loads on a building to the ground.

"FOURPLEX" means four dwelling units so attached that each unit has two common party walls.

"FREESTANDING SIGN" " - See S. 9.2.1

"FRONTAGE" means the length of a street boundary measured along the front lot line. On double fronting lots all sides of a lot abutting to streets shall be considered frontage.

"FUNERAL HOME" means a development used for the preparation of the dead for burial or cremation, and the holding of funeral services.

"GARAGE" means an accessory building or part of the principal building, designed and used primarily for the storage of motor vehicles.

"GARDEN CENTRE" means a development primarily for the retail sales of plants and plant materials, and may include the sale of associated hardware, landscaping materials, and hard landscape fixtures, or garden amenities, on-site outdoor cultivation or propagation of plants or storage or rocks or other heavy landscaping materials.

"GAS BAR" means an establishment used for the sale of gasoline, propane or other fuels, the sale of lubricating oils and other automotive fluids or motor vehicle accessories, but does not include service stations or automotive repair establishments.

"GOVERNMENT SERVICE" means a development providing Crown Corporation, or municipal, provincial or federal government services directly to the public. Typical uses include but are not limited to municipal offices, taxation offices, courthouses, postal stations, staffing and employment offices, school board office, first nation services, health authority office, and social service offices, which result in a significant client visitation. It does not include essential public services, correctional centres and schools.

"GRADE, DRAINAGE" means the ground elevations established in a drainage plan for a lot attached to the application for a development permit as approved by the Development Authority for the purpose of controlling the flow of surface water on the lot.

"GREENHOUSE" means a development where the raising, storage, basic processing and sale of fruits and vegetables, including bedding, edible, household and ornamental plants. This use includes nurseries.

"GROSS LEASABLE AREA" means the total floor area of the building contained within the outside surface of the exterior and basement walls and includes enclosed and heated malls but excludes mechanical and utility rooms, public washrooms, stairwells and elevators.

"HABITABLE ROOM" means a room or enclosed space used or useable for human occupancy, including but not limited to kitchens, bedrooms, living rooms, family rooms, and dens, excluding non-habitable rooms which include bathrooms, laundries, pantries, foyers, hallways, entry ways, storage areas and rooms in basements or cellars used only for recreational purposes or any space in a dwelling providing a service function and not intended primarily for human occupancy.

"HAZARD AREA" means an area identified by the Development or Subdivision Authority, as the case may be, in consultation with Alberta Environment and Sustainable Resource Development, the Alberta Energy and Utilities Board, the Health Unit, or other provincial agencies, as being potentially hazardous or less suitable for development due to public safety and/or increased liability relating to soils, slopes, groundwater, flooding or proximity to resource extraction works or facilities, particularly sour gas works or facilities.

"HEAVY EQUIPMENT SALES, RENTAL AND REPAIR" means a development used for the sales, rental and repair of tools, construction equipment, commercial vehicles or industrial equipment.

"HIGHWAY" means Highway 32 or 43 within the Town limits.

"HOME OCCUPATION" means any occupation, trade, profession or craft, other than a day care facility or bed and breakfast as defined in this Bylaw, carried on by an occupant of a residential building as a use secondary to the residential use of the building and which does not change the character thereof or have any exterior evidence of such secondary use other than a small nameplate not exceeding 0.3 m in area. A home occupation does not include the keeping of stock-in-trade, nor the employment of more than one paid assistant other than the occupant and the occupant's family.

"HOME OFFICE" means a home occupation, which is limited to the operation of an office in the residence and employs only occupants of the residence in the office operation.

"HOSPITAL" means an institutional development used to provide in-patient and out-patient health care to the public. Typical developments may include a community health centre, accommodation for the overnight care of patients, eating establishments, offices and any other uses which are accessory to the principal use.

"HOTEL" means a development used for the provision of rooms or suites for temporary accommodation where the rooms obtain access from a common interior corridor but may have a meal service for guests. Hotels may include meeting rooms and minor/major food and beverage establishments. "HOUSEHOLD" means a single person occupying a dwelling unit; or two or more persons related by heredity, marriage, a common law relationship or adoption who together are occupying a dwelling unit; or not more than three unrelated persons occupying a dwelling as a single housekeeping unit.

"HOUSEHOLD EQUIPMENT REPAIR SERVICE" means a development used for the provision of repair services to goods, equipment and appliances normally found within the home. This use class includes electronics, computers, radio, television and appliance repair shops, furniture refinishing and upholstery shops.

"INDUSTRIAL SUPPORT" means a development that provides cleaning, servicing, repairing or testing of materials, goods and equipment normally associated with natural resource industries and may include the storage or shipping of such materials, goods and equipment, including petrochemical products and supplies. This definition applies to oil and gas and forestry industry support operations and includes, but is not limited to, seismic and surveying, well servicing, oilfield haulers, pipeline contractors and welding operations.

"INDUSTRIAL SUPPORT OFFICES" means a development that provides office support services to industry. Typical uses include printing and duplicating services, laboratories, oilfield services, construction trade or construction contractor.

"INDUSTRIAL USE, GENERAL" means the manufacturing, processing, assembling, cleaning, repairing, servicing, testing, storage, warehousing, distribution or shipment of materials, finished goods, products or equipment. General industrial use does not include uses listed under heavy industrial use.

"INDUSTRIAL USE, HEAVY" means the manufacturing, processing, assembling, cleaning, repairing, servicing, testing, storage, warehousing, distribution or shipment of concrete, asphalt, gravel, cement, lime, brick, tar or forestry products

"INFLATABLE SIGN" – See S. 9.2.1"LANDSCAPED AREA" means an area designed, constructed and laid out so as to maintain, change or modify the natural features of a lot to make it attractive and desirable by the use of grass, trees, shrubs, ornamental planting, fencing and walks.

"LANDSCAPING" means the modification and enhancement of a site through the use of any or all of the following elements: (a) soft landscaping consisting of vegetation such as trees, shrubs, hedges, grass and ground cover; and (b) hard landscaping consisting of non-vegetative materials such as brick, stone, concrete, tile, and wood, excluding monolithic concrete and asphalt.

"LANE" means a narrow road intended to give vehicular access to the rear of a building or lot.

"LIBRARY" means an institutional use containing an organized collection of sources of information and similar resources, made accessible to a defined community for reference or borrowing.

"LAUNDROMAT" means a for-profit commercial business providing laundry facility with multiple washing and drying facilities.

"LOADING SPACE" means a space provided on a site to accommodate a commercial vehicle on a temporary basis for loading or unloading of goods and materials.

"LOT" means (a) a quarter-section; (b) a river lot or settlement lot shown on an official plan, as defined in the Surveys Act, that is filed or lodged in a Land Titles Office; (c) a part of a parcel described in a certificate of title if the boundaries of the part are described in the certificate of title other than by reference to a legal subdivision; or (d) a part of a parcel described in a certificate of title if the boundaries of the part are described in a certificate of title if the boundaries of the part are described in a certificate of title by reference to a plan of subdivision. "LOT, INTERIOR" means a lot which is bounded by only one road.

"MAJOR" means where added as a prefix or suffix to a permitted or discretionary use, a use which due to its nature or relatively larger scale will, at the discretion of the Development Authority, have an increased impact on surrounding uses.

"MANUFACTURED HOME" means a transportable dwelling unit suitable for permanent occupancy designed to be transported on wheels, and upon arrival at the site at which it is to be located is ready for occupancy, apart from incidental operations such as placement on foundation supports and connection to utilities.

"MANUFACTURED HOME PARK" means a site designated for Manufactured homes under this Bylaw, which contains sites designated for leasehold tenure, which has not been subdivided by plan of survey.

"MANUFACTURED HOME SALES AND SERVICE" means development used for the sale or rental of new or used Manufactured homes, including maintenance and servicing, and the sale of parts and accessories.

"MANUFACTURED HOME, DOUBLE-WIDE" means a Manufactured home consisting of two separate units designed to be joined on site to form one Manufactured home dwelling.

"MANUFACTURED HOME, SINGLE-WIDE" means a Manufactured home consisting of a single unit designed to be transported on wheels, and upon arrival at the site at which it is to be located is ready for occupancy, apart from incidental operations such as placement on foundation supports and connection to utilities.

"MANUFACTURED HOME SUBDIVISION" means a subdivision of lots specifically for the development or placement of Manufactured homes.

"MINI-STORAGE FACILITY" means the commercial use of a building for the rental of smallcompartmentalized indoor storage units to the general public, with each unit in the building not exceeding 50m² in area.

"MINOR" means where added as a prefix or suffix to a permitted or discretionary use, a use which due to its nature or relatively small size will, at the discretion of the Development Authority, have a limited impact on surrounding uses, or which is intended to serve a small or local rather than a major or municipal area.

"MIXED USE DEVELOPMENT" means a building designed for more than one type of land use on the same parcel of land, such as residential and retail development, residential, and office and retail development, or office and warehouse development.

"MODULAR HOME" means a prefabricated or factory-built frame or shell which comprises the wall or siding of a proposed dwelling. More specifically, a modular unit represents only a section of the dwelling and such a unit has neither chassis, running gear, nor its own wheels, but units may be connected sideby-side or vertically, and completed to form one or more complete dwelling units for year-round occupancy. A modular home herein defined does not include, as defined elsewhere in this Bylaw, singlewide manufactured home, double-wide manufactured home, a holiday trailer or recreational vehicle.

"MOTEL" means a development used for the provision of rooms or suites for temporary accommodation where each room or suite has its own exterior access, may be equipped with individual kitchen facilities, and may have a meal service for guests. Motels may include food and beverage establishments. "MOVING AND CARTAGE FIRM" means a development that uses vehicles for the delivery of goods, where such vehicles are not available for sale or long term lease.

"MULTIPLE FAMILY DWELLING" means a dwelling containing three or more dwelling units.

"MUNICIPAL DEVELOPMENT PLAN" means the Town of Whitecourt Municipal Development Plan and any amendments thereto.

"MUNICIPAL GOVERNMENT BOARD" means the provincial body that hears and decides matters brought before it pursuant to the Act.

"MUNICIPAL PLANNING COMMISSION" means a municipal planning commission as established by Bylaw.

"VIOLATION TAG" means a tag or ticket wherein the person alleged to have committed a breach of the provisions of this bylaw is given an opportunity to pay a voluntary penalty to Whitecourt in lieu of prosecution for the offence.

"MUSEUM OR GALLERY" means a use of a building, or part of a building, and any uses accessory to the principal use, for the preservation and presentation of works of art, or cultural, historical, or scientific objects and information and open to the recreation and education of the public.

"NATURAL RESOURCE DEVELOPMENT" means those uses of lands or buildings, which are governed by the location of a natural resource and which involve the extraction, removal, or on-site processing, and/or storage of a natural resource. Typical uses include sand and gravel excavation, sand and gravel processing, logging, forestry operations, petroleum exploration, petroleum extraction, and mining.

"NOISE SENSITIVE LAND USES" means churches, schools, hospitals, dwellings and other land uses where activities would be adversely affected by high noise levels from abutting land uses.

"NON-CONFORMING BUILDING OR USE" means a building or use (a) that is lawfully constructed or lawfully under construction at the date of this Bylaw or any amendment thereof affecting the building or land on which the building or use is situated becomes effective; and (b) that on the date this Bylaw or any amendment thereof becomes effective does not, or when constructed will not, comply with this Bylaw.

"OCCUPANCY" means the use or intended use of a building or part thereof for the shelter or support of persons or property.

"OIL AND GAS SERVICES AND SUPPORT" (Previously Oilfield Support Services) means a development that provides cleaning, servicing, repairing or testing of materials, goods and equipment normally associated with the oil and gas industry and may include the storage or shipping of such materials, goods and equipment, including petrochemical products and supplies provided such storage is in accordance with all applicable provincial and federal statutes. This definition also applies to oil and gas industry support operations and includes, but is not limited to, seismic and surveying, well servicing, oilfield haulers, pipeline contractors and welding operations.

"OFF-SITE LEVIES" means the monies collected by the Town from a developer to assist with the payment of the portion of the off-site services that they will use.

"OFF-SITE SIGN" - See S. 9.2.1

"OFF-STREET PARKING LOT" means an off-street facility or area for the parking of three or more vehicles.

"ON-SITE SIGN" " - See S. 9.2.1

"PARAPET WALL" means that part of an exterior, party wall or firewall extending above the roofline, or a wall, which serves as a guard at the edge of a balcony or roof.

"PARCEL" means the aggregate of the one or more areas of land described in a certificate of title or described in a certificate of title by reference to a plan filed or registered in a Land Titles Office.

"PARK" means land developed for public recreational activities that do not require major buildings or facilities, and may include picnic areas, playgrounds, pedestrian and bicycle paths, landscaped areas and associated public washrooms.

"PARKING LOT" means the area or structure set aside for the storage and parking of vehicles and includes parking stalls, loading spaces, aisles, entrances and exits to the area, and traffic islands where they are part of the parking facility.

"PARKING STALL" means a space set aside for the parking of one vehicle.

"PERMITTED USE" means the use of land or a building provided for in this Bylaw for which a development permit must be issued, with or without conditions, by the Development Authority.

"PERSONAL SERVICE ESTABLISHMENT" means a development used for the provision of personal services to an individual, which are related to the cleaning and repair of personal effects or for the care and appearance of the body. Typical uses include the following and such similar uses as hairdressers, shoe repair, dressmakers, dry cleaning facility, and jeweller.

"PLACES OF WORSHIP" means a development used by a religious organization for worship and related religious, philanthropic, or social activities including rectories, manses, and accessory buildings. Typical uses include churches, chapels, mosques, temples, synagogues, parish halls, convents and monasteries, and any uses which are accessory to the principal use.

"PORCH" means an entrance structure typically attached to the front or sides of a building at the ground floor entry level, consisting of a roof and floor, where the front and sides of the structure may be enclosed by solid walls or windows or unenclosed where the front and/or sides remain open to the elements.

"PORTABLE SIGN" " - See S. 9.2.1

"PORTABLE SIGN, OFF-SITE" " - See S. 9.2.1

"POWER GENERATION FACILITY" means a development for the generation of electrical power.

"PRINCIPAL BUILDING OR USE" means a building or use which, in the opinion of the Development Authority, (a) occupies the major or central portion of a site; (b) is the chief or main building or use among one or more buildings or uses on the site; or (c) constitutes by reason of its use the primary purpose for which the site is used. There shall be no more than one principal building on each site unless specifically permitted in this Bylaw.

"PRINCIPAL LIVING ROOM WINDOW" means the main or largest window in the living room.

"PRIVACY ZONE" means an area immediately abutting to a dwelling unit with direct access to the dwelling unit that is fenced, screened or otherwise separated from direct exposure or access to abutting dwelling units.

"PRIVATE CLUB OR LODGE" means a development used for the meeting, social or recreational activities of members of non-profit, philanthropic, social service, athletic, business or fraternal organizations, and does not include any on-site residence(s).

"PRIVATE SWIMMING POOL" means a swimming pool as defined in the Alberta Building Code.

"PROFESSIONAL, FINANCIAL, OFFICE, HEALTH AND BUSINESS SUPPORT SERVICE" means a development primarily used for the provision of professional, management, administrative, consulting, and financial services. Typical uses include the following and similar uses as offices of lawyers, accountants, engineers, planners, and architects; offices for real estate and insurance firms; clerical, secretarial, employment, telephone answering, and similar office support services; banks, credit unions, loan offices and similar financial uses; printing establishments, film processing establishments, janitorial firms, medical practitioners and business equipment repair shops.

"PROJECTING SIGN" " - See S. 9.2.1

"PUBLIC UTILITY" means a development used to provide one or more of the following for public consumption, benefit, convenience or use: (a) water; wastewater or storm water; (b) public transportation operated by or on behalf of Whitecourt; (c) communication; (d) drainage ditch; (e) natural gas; (f) electric power; or (g) heat. It includes communications towers and the buildings required to operate the public utility.

"PUBLIC UTILITY LOT" means a lot or parcel of land used in the distribution, maintenance and housing of a public utility.

"QUASI-PUBLIC USE" means a privately-owned development for the meeting, social, recreational or educational activities of its members, which may or may not include the general public. Typical quasi-public uses include private schools, hospitals, and cemeteries. Quasi-public use does not include commercial schools.

"QUEUING SPACE' means a parking stall positioned adjacent to an internal site sidewalk or walkway connected to a primary use building to be used for quick and temporary ingress and egress of passenger vehicles.

"RECREATIONAL FACILITY, INDOOR" means a development providing facilities that are available to the public for sports and recreational activities conducted indoors. Typical uses include indoor games, indoor swimming pools, ice rinks, gymnasiums, indoor tennis courts, and indoor athletic fields.

"RECREATIONAL FACILITY, OUTDOOR" means a development providing facilities that are available to the public for sports and recreational activities conducted outdoors. Typical uses include golf courses, outdoor swimming pools, ice rinks, sports fields, parks, outdoor tennis courts, unenclosed ice surfaces or rinks, athletic fields, boating facilities, bowling greens, and fitness trails.

"RECREATION VEHICLE" means a vehicle or portable structure designed to be carried on a motor vehicle, towed behind a motor vehicle, or designed and built to be transported on its own wheels, to provide temporary living accommodation for travel and/or recreational purposes. This includes such vehicles as motor homes, fifth wheel trailers and holiday trailers, but does not include a manufactured home.

"REGISTERED OWNER" means (a) in the case of land owned by the Crown in right of Alberta or the Crown in right of Canada, the Minister of the Crown having the administration of the land; or (b) in the case of any other land: (i) the purchaser of the fee simple estate in the land under an agreement for sale that is the subject of a caveat registered against the Certificate of Title in the land and any assignee of the purchaser's interest that is the subject of a caveat registered against the Certificate dagainst the Certificate of Title; or (ii) in the

absence of a person described in paragraph (i), the person registered under the Land Titles Act as the owner of the fee simple estate in the land; or (c) in the case of any property other than land, the person in lawful possession of it.

"RETAIL – CONVENIENCE" means a development used for the retail sale of those goods required by area residents on a day-to-day basis in an enclosed building which does not exceed 372.0 m² of public floor area. Typical uses include small food stores, drug stores, video sales and rentals, and variety stores selling confectionery, tobacco, groceries, beverages, pharmaceuticals, and personal care items, hardware or printed matter. This use does not include an adult entertainment facility or retail store (drug paraphernalia).

"RETAIL – GENERAL" means a development used for the retail sale of groceries, beverages, liquor, cannabis, household goods, furniture and appliances, clothing, work and safety apparel, home improvement supplies, garden supplies, printed matter, confectionery, tobacco, pharmaceutical and personal care items, automotive parts and accessories, office equipment, stationery, and other similar goods from within an enclosed building. Bylaw 1506-1 1/25/16; Bylaw 1506-5 7/23/18

"RETAIL – HILLTOP COMMERCIAL" means a development used for the retail sale of beverages, liquor, cannabis, printed matter, confectionery, tobacco, personal care items, automotive parts and accessories, stationery and similar goods from within an enclosed building. Personal apparel shall be excluded from this use, with the exception of work and safety apparel.

Bylaw 1506-1 1/25/16; Bylaw 1506-5 7/23/18

"ROAD" means a government road allowance or road plan under the jurisdiction and control of providing public road access/egress to/from parcels of land. The terms "road-right-of-way" and "road" may have the same meaning.

"ROOF SIGN" " - See S. 9.2.1.

"ROW HOUSING" means a group of three or more dwelling units having a common wall or structural feature, but in no case being located above or below each other.

"SALVAGE ESTABLISHMENT" means development used for the collection and temporary storage of materials. These developments operate out of doors within a fenced compound.

"SCHOOL" means a development that is publicly supported and involves public assembly for education, training or instruction purposes, and includes dormitories and the administration offices required for the provision of such services on the same site. Typical uses include, but are not limited to, public and separate schools, community colleges, universities, and technical and vocational schools, but do not include commercial schools.

"SCREENING" means, without restricting the generality of the following, a row of trees, shrubs, earth berm or fencing that provides visual screening and separation and/or noise attenuation between lots and/or between lots and roadways.

"SECONDARY SUITE" means a second self-contained dwelling unit within a development, which meets the requirements of Section 7-12 and any other applicable requirements or regulations.

"SECURITY SUITE" means an accessory building occupied by the registered owner or an employee of the registered owner of the property for the primary purpose of site security control.

"SEPARATION DISTANCE" means the horizontal distance provided around dwellings to provide adequate light, privacy and air for various activities within a dwelling. The minimum separation distance varies depending upon the nature of dwelling space such as living rooms, habitable rooms and non-

habitable rooms. The separation distance may be calculated entirely within a parcel of land or may be applied between two (2) adjacent buildings located on two (2) separate parcels.

"SERVICE STATION" means an establishment used for the sale of gasoline, propane or other automotive fuels; and may include as an accessory use the sale of lubricating oils or other automotive fluids or accessories for motor vehicles, servicing and minor repair of motor vehicles, charge points for electric vehicles, and a towing service dispatch point. This use does not include specialty motor repair shops and motor vehicle repair establishments which do not include retail sale of automotive fuels, but does includes a cardlock facility.

"SERVICES" means installations/programs providing for and/or relating to the treatment and distribution of potable water, the management of storm water, the collection and treatment of sewage, roads, sidewalks, street lighting and shallow services such as electricity, gas and telephone; and education, recreation, fire protection, policing, health, welfare and other social programs that support the community.

"SETBACK" means the distance that a development or a specified portion of it must be set back from a property line. The setback shall be measured perpendicularly from the applicable front, rear or side property line to any portion of the building foundation.

"SHOPPING CENTRE" means an architecturally unified group of retail and personal service establishments on a site planned and developed and managed as a single operating unit or group of owners or tenants and characterized by the sharing of common parking areas and driveways.

"SHOW HOME" means a permanent dwelling, which is constructed for the temporary purpose of illustrating to the public the type or character of a dwelling or dwellings to be constructed in other parts of a subdivision or development area.

"SIGHT TRIANGLE" means that triangle formed by a straight line drawn between two points on the exterior boundaries of the said lot a specified distance from the point where they intersect. Sight Triangle distances are as outlined in Figure 1.8.4.

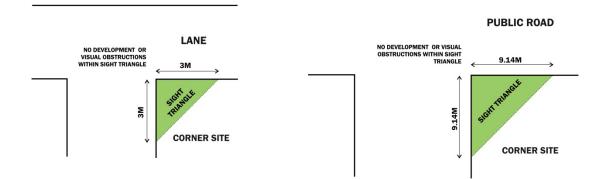


Figure 1.8.4 Sight Triangles for Lanes and Public Roads

"SIGN" " - See S. 9.2.1

"SIGN AREA" " - See S. 9.2.1

"SIGN ILLUMINATION" " - See S. 9.2.1

"SIMILAR USE" means a specific use of land or of a building that is not expressly mentioned or delineated in this Bylaw but which the Development Authority or Subdivision Authority, as the case may be, has determined to be similar in character, purpose, intent and/or impact to a use listed as a Permitted or Discretionary Use in the land use District in which such use is proposed and where this Bylaw has expressly authorized the Development Authority or Subdivision Authority, as the case may be, to consider applications as similar use application.

"SINGLE DETACHED DWELLING" means a dwelling intended for occupancy by one household which is constructed upon on a permanent foundation and/or basement but does not include a single or double-wide Manufactured home.

"SITE" means one or more lots or parcels for which an application for a development permit is made, and may include streets, lanes, walkways and any other land surface upon which development is proposed.

"SITE AREA" means the total area of a site.

"SITE COVERAGE" means the combined area of all buildings or structures upon the lot, measured at the approved grades, including all porches, cantilevers and verandahs, enclosed terraces, and non-permeable decks, sheds; such area shall include stairwells, and all other space within a building. Such buildings and structures do not include steps, eaves, cornices, pathways and similar projections. With the exception of the R-4 and R-MHP Districts, site coverage for all residential Districts shall also include hard surfaced areas with the exception of pathways.

"SITE DEPTH" means the average distance between the front and rear site boundaries.

"SITE, INTERIOR" means a site, which is bounded by only one street.

"SITE PLAN" means a plan showing the boundaries of the site, the location and use(s) or proposed use(s) of all existing and proposed buildings upon the site, the use(s) or the intended use(s) of the portions of the site on which no buildings are situated, and showing drainage, fencing, screening, grassed areas, any fixtures and any other significant features located on the site and abutting public roadways, sidewalks and above-grade public utilities.

"SITE WIDTH" means the average distance between the side boundaries of a site. The minimum site width is measured at the distance between the side boundaries of the site, at the permissible front yard setback.

"SOCIAL CENTRE" means an indoor facility designed for multipurpose activities including social gathering, multicultural programs and community activities for all age groups in a manufactured home park. A typical Social Centre may also include a kitchen facility as an accessory use.

"SPLIT LEVEL" means a dwelling that has three or more living areas, each separated from the next by one half-storey, not including the basement.

"STATUTORY PLAN" means an Intermunicipal Development Plan, Municipal Development Plan, Area Structure Plan, or Area Redevelopment Plan pursuant to the Act.

"STOREY" means the habitable space between the upper face of one floor and the next above it. The upper limit of the top storey shall be the ceiling above the topmost floor. The first storey of a building shall be considered any habitable space with a lower ceiling face that is more than 1.5m above grade.

"STOREY, HALF" means that part of any building wholly or partly within the framing of the roof, where the habitable floor area is not more than 70% of the ground floor.

"STRUCTURAL ALTERATION" means any development or construction, including a renovation or addition to a building that affects the structural integrity or access to or within a building, unless determined otherwise by a Safety Codes Officer.

"STRUCTURE" means anything constructed or erected on the ground, or attached to something on the ground, and includes all buildings.

"SUBDIVISION" means the division of a parcel of land into one or more smaller lots by a plan of subdivision or other instrument.

"SUBDIVISION AUTHORITY" means the Municipal Planning Commission and, as the case may be, any other designated person or persons responsible for receiving, considering and deciding on subdivision applications and any other related duties pursuant to the Act, the Subdivision and Development Regulation and this Bylaw.

"SUBDIVISION AND DEVELOPMENT APPEAL BOARD" means the Town of Whitecourt Subdivision and Development Appeal Board as established by Bylaw.

"TEMPORARY BUILDING" means a structure which is permitted to exist for a maximum of six (6) months, or such period of time as determined by the Development Authority.

"TEMPORARY USE" means a use which is permitted for a maximum of six (6) months, or such period of time as determined by the Development Authority.

"TEMPORARY SIGN" " - See S. 9.2.1

"THEATRE" means development specifically intended for an assembly of people to view live performances, and or motion pictures. Typical uses include auditoria, cinemas, and concert halls.

"TRAVEL INFORMATION CENTRE" means a use that provides visitors and the traveling public with information on local attractions, lodgings, maps and other relevant items.

"TOWN HOUSING" means a group of three or more dwelling units having a common wall or structural feature, but in no case being located above or below each other.

"TRIPLEX" means a building containing three dwelling units each with individual exterior access. Triplex does not include town housing.

"USE" means a use of land or a building as determined by the Development Authority.

"VARIANCE" means an alteration or change to a standard prescribed by this Bylaw that is authorized by the Development Authority or the Subdivision and Development Appeal Board.

"VETERINARY CLINIC" means a development for the purpose of treatment, boarding, training, or grooming of animals and includes retail sales of associated products. This includes such uses as veterinary clinics and grooming, boarding, impounding and quarantining facilities and animal shelters, but does not include the sale of animals.

"WALKWAY" means a public right-of-way in which no motor vehicle, as defined in the Motor Vehicle Administration Act, is permitted to operate.

"WAREHOUSE, DISTRIBUTION AND STORAGE" means the use of a building and site primarily for the keeping of goods, merchandise, or parts, including trucking terminals and inter-modal transfer areas.

"WASTE MANAGEMENT" means a site used primarily for the storage, processing, treatment and disposal of solid and liquid wastes, which may have adverse environmental impact on sites either abutting or in the vicinity by virtue of potential emissions and appearance. Typical uses include sanitary landfills, garbage transfer and compacting stations, facilities for the recycling of materials, incinerators, sewage lagoons, wrecking and scrap metal yards, and similar uses.

"WATERBODY/WATERCOURSE" means the bed and shore of a river, stream, lake, creek, lagoon, swamp, marsh, or other natural body of water whether it contains or conveys water continuously or intermittently.

"WHITECOURT" means the Town of Whitecourt.

"WHOLESALE ESTABLISHMENT" means the use of a building and site primarily for the sale of commodities to retailers or wholesalers and shall include the sale of commodities for the purpose of carrying on any trade or business.

"WORK AND SAFETY APPAREL" means protective clothing, helmets, goggles, or other garments or equipment worn for job-related occupational health and safety purposes and designed to protect the wearer's body from injury or infection. Examples of work and safety apparel include steel toe footwear, hardhats, hearing and eye protection, high visibility wear, flame resistant wear, and other protective apparel designd to impose a barrier between the wearer and the working environment and/or natural elements (protection from wind, water heat/cold, chemicals, biohazards, airborne particulate matter, physical impact, etc.) Bylaw 1506-1 1/25/16

"YARD" means a required open space unoccupied and unobstructed by any structure or portion of a structure above the general ground level of the graded lot, unless otherwise permitted in this Bylaw.

"YARD, FRONT" means that portion of the site extending across the full width of the site from the front property boundary of the site to the closest foundation wall of the building. A site abutting onto two streets or more shall have a front yard on each street in accordance with the front yard requirements of this Bylaw.

"YARD, REAR" means that portion of the site extending across the full width of the site from the rear property boundary of the site to the closest rear foundation wall of the building.

"YARD, SIDE" means the yard between the side boundary of a parcel and the closest side foundation wall of the principal parcel and the closest side foundation wall of the principal building and lying between two imaginary lines representing the extensions of the front and rear foundation walls of the principal building to the front and rear property lines.

"ZERO SIDE YARD" means a case in which a development is permitted to be built on the side lot line, with no required side yard setback.

"ZOO" means a development that maintains a collection of wild animals, typically in a park or garden setting, for study, conservation, or display to the public.

2 DEVELOPMENT CONTROL AGENCIES

2.1 DEVELOPMENT OFFICER

- 2.1.1 The office of the Development Officer is hereby established.
- 2.1.2 The Development Officer shall perform such duties that are specified in Section 3 of this Bylaw.
- 2.1.3 The Development Officer shall keep and maintain for the inspection of the public during all reasonable hours, a copy of this Bylaw and all amendments thereto; and keep a register of all applications for development, including the decisions thereon and the reasons therefore.
- 2.1.4 For the purposes of the Act, the Development Officer is hereby declared to be an authorized person of Council.

2.2 MUNICIPAL PLANNING COMMISSION

2.2.1 The Municipal Planning Commission established by Bylaw No. 1113 shall perform such duties as are specified in this Bylaw, Bylaw No. 1113, and the Act.

2.3 SUBDIVISION & DEVELOPMENT APPEAL BOARD

2.3.1 The Development Appeal Board established by Bylaw No. 1112 shall perform such duties as are specified in Section 4 of this Bylaw, Bylaw No. 1112, and the Act.

3 DEVELOPMENT PERMITS, RULES & PROCEDURES

3.1 CONTROL OF DEVELOPMENT

3.1.1 No development other than that designated in Section 3.3 shall be undertaken within Whitecourt unless an application for it has been approved and a development permit has been issued.

3.2 PERMIT FEES

3.2.1 All fees and charges under and pursuant to this Bylaw with respect to development permits shall be as established by Council Resolution.

3.3 WHERE A PERMIT IS NOT REQUIRED

- 3.3.1 Except as provided in Section 3.3.2, no person shall commence any development unless they have been issued a development permit in respect thereof.
- 3.3.2 The following developments shall not require a development permit:
 - a) The erection or construction of gates, fences, walls or other means of enclosure of less than 0.9m in height in front yards and less than 1.8m in side and rear yards, and the maintenance, improvement and other alterations of any gates, fences, or walls or other means of enclosure;
 - A temporary building, not to be used for residential purposes and no greater than 20.0m², the sole purpose of which is incidental to the erection or alteration of a building, for which a permit has been issued under this Bylaw;
 - c) The maintenance and repair of public works, services and utilities carried out by or on behalf of federal, provincial and municipal public authorities on land which is publicly owned or controlled;
 - d) Hard-surfacing of any yard area on a residential lot for the purposes of providing vehicular access from a public roadway to an on-site parking stall, provided that such hard-surfacing does not exceed 7.5m in width within the property, would not cause a property to be in noncompliance of site coverage regulations, and does not drain onto abutting properties;
 - e) The erection of towers, flag poles and other poles not exceeding 4.5m in height provided that the structure is not located in a front yard or on a building or structure;
 - f) The construction of an accessory building less than 10.0m² in area, or a ground-level deck less than 15.0m², providing that the side and rear setbacks and site coverage regulations are maintained;
 - g) Landscaping where the proposed grades will not adversely affect the subject of abutting properties, except where landscaping forms part of a development, which requires a development permit; or
 - h) Home offices, provided they meet the requirements of Section 7.8.

3.4 CONFORMING AND NON-CONFORMING USES AND BUILDINGS

- 3.4.1 If on or before the day on which this Bylaw or any Bylaw for the amendment thereof comes into force, a development permit has been issued where the enactment of this Bylaw would render the development in respect of which the permit was issued a non-conforming use or non-conforming building, the development permit continues in effect, notwithstanding the enactment of this Bylaw.
- 3.4.2 A non-conforming use of land or a non-conforming use of a building may be continued but if that use is discontinued for a period of six (6) consecutive months or more, any future use of the land or building shall conform with the provisions of the Land Use Bylaw then in effect.
- 3.4.3 The non-conforming use of part of a building may be extended throughout the building, whether or not it is a non-conforming building but shall not be enlarged or added to and no structural alterations shall be made thereto or therein.
- 3.4.4 A non-conforming use of part of a lot shall not be extended or transferred in whole or in part to any other part of the lot and no additional buildings shall be erected upon the lot while the non-conforming use continues.
- 3.4.5 A non-conforming building may continue to be used but the building shall not be enlarged, added to, rebuilt or structurally altered except:
 - a) As may be necessary to make it a conforming building; or
 - b) As the Development Authority considers necessary for the routine maintenance of the building.
- 3.4.6 If a non-conforming building is damaged or destroyed to the extent of more than 75% of the value of the building above its foundation, the building shall not be repaired or rebuilt except in conformance with this Bylaw.
- 3.4.7 The use of land or the use of a building is not affected by reason only of a change of ownership, tenancy or occupancy of the land or building.
- 3.4.8 Any building which encroaches into the front, rear or side yard, or any or all of them, to a maximum of 10% of the setbacks required by this or any previous Bylaw, or 0.5m, whichever is the lesser distance, shall hereafter be deemed to conform to the setback requirements of this or any previous Bylaw if the building:
 - a) Conforms to any site plan or development permit approved by the Development Authority; and
 - b) Does not encroach into the abutting lands.

3.5 APPLICATION FOR DEVELOPMENT PERMIT

- 3.5.1 An application for a development permit shall be made to the Development Authority in writing and shall include:
 - a) A completed application form;
 - b) The signature of the registered owner and, where applicable, the agent authorized by the owner to make application;

- c) State the proposed use or occupancy of all parts of the land and buildings, and such other information as may be required by the Development Authority;
- d) The address and legal lot information for the subject site of development;
- e) The value and size of the proposed construction;
- f) The estimated dates of commencement and completion of the proposed development;
- g) Confirmation of abandoned wells that may exist on the subject site;Site plans at a scale satisfactory to the Development Authority, showing the following:
 - i) Legal descriptions of parcel;
 - ii) Front, side and rear yards;
 - iii) North point;
 - iv) Floor plans and elevations of sections;
 - v) Where applicable, the exterior elevations showing height, horizontal dimensions and finishing materials of all buildings, existing and proposed; and
 - vi) Location of existing and proposed municipal and private local improvements, principal building and other structures including accessory building, garages, carports, fences, driveways, paved areas, and major landscaped areas including buffering and screening areas where provided.
- h) At the discretion of the Development Authority, site plans may also be required to show any or all of the following:
 - i) Outlines of the roof overhangs on all buildings;
 - ii) The grades of the abutting streets, lanes and sewers servicing the property;
 - iii) The lowest finished floor elevation in either the basement or main floor in the principal and accessory buildings where applicable;
 - iv) On a vacant parcel in a residential District, the suggested location for a future driveway and garage or carport, if the application itself does not include such building as part of the proposal;
 - v) Any other pertinent information or tests required by the Development Authority respecting the site of abutting lands;
 - vi) Storm drainage plan;
 - vii) Easements;
 - viii) Existing and proposed utility rights-of-way; and
 - ix) Location of all lighting and light standards, catch basins, utility poles, hydrants and utility fixtures.
- i) A development permit application fee.

3.6 DEVELOPMENT AUTHORITY DISCRETION

Permitted Use Applications

- 3.6.1 Upon receipt of a completed application for a development permit for a permitted use, the Development Officer shall approve, with or without conditions, an application for a permitted use where the proposed development conforms to this Bylaw, and:
 - a) May require a letter of guarantee or an irrevocable letter of credit from the applicant to secure performance of any of the conditions of a development permit;
 - b) May require as a condition of issuing a development permit, that the applicant enter into an agreement with Council to construct or pay for the construction of public roadways, pedestrian walkways, parking and loading facilities, utilities, landscaping and any off-site levy or redevelopment levy imposed by Bylaw. To ensure compliance with the conditions in the agreement, the Town may register a caveat against the said lands in favour of the Town; or
 - c) Where, in the opinion of the Development Officer, the proposed use is of a temporary nature, a temporary development permit may be issued.

Discretionary Use Applications

- 3.6.2 Upon receipt of a completed application for a development permit for a discretionary use, the Development Officer shall:
 - Refer application of discretionary uses to any relevant municipal department or agencies for comment;
 - b) Review the application and refer the application with recommendations to the Municipal Planning Commission for decision; and
 - c) The Municipal Planning Commission shall approve, with or without conditions, or refuse the application, giving reasons for the refusal; or
 - d) The Municipal Planning Commission may, prior to making a decision, refer any application of permitted or discretionary uses to any municipal department or agencies for further comment; and
 - e) Where the Municipal Planning Commission is of the opinion that the proposed use is of a temporary nature, the Commission may issue a temporary development permit; and
 - f) The Municipal Planning Commission may refuse or approve with conditions any development if, in the opinion of the Commission, the proposed development will detract from the character or appearance of the general development in the area; or
 - g) The Municipal Planning Commission may require as a condition of development, prior to the issuance of a development permit, that:
 - i) The applicant provide a letter of guarantee or an irrevocable letter of credit in order to secure performance of any of the conditions of a development permit; or

ii) That the applicant enter into an agreement with Council to construct or pay for the construction of public roadways, pedestrian walkways, parking and loading facilities, utilities, landscaping, and off-site levy or redevelopment levy imposed by Bylaw. To ensure compliance with the conditions in the agreement, a caveat may be registered in favour of the Town.

Variances

- 3.6.3 Notwithstanding Section 3.6.1 and 3.6.2, the Development Officer may approve a variance to an approved permitted use development that does not comply with this Bylaw if, in their opinion the proposed development would not:
 - a) Unduly interfere with the amenities of the neighbourhood; or
 - b) Materially interfere with or affect the use, enjoyment or value of neighbouring properties; and
 - c) Involve the variance of any setback or regulation by more than 20%, with the exception of the following:
 - i) The Development Officer shall have the discretion to allow a variance for a fence in a front yard up to a height of 1.8m; and
 - ii) The Development Officer shall have the discretion to allow a driveway up to 18.0m in width at the property line, up to a maximum of 30.0m at the curb in commercial and and industrial land use districts.
 - d) Involve the variance of floor area as stipulated in the applicable land use District, and the proposed development conforms to the use prescribed for that land or building in this Bylaw.
- 3.6.4 The Development Officer shall refer all applications that require variance for any setback or regulation by more than 20% to the Municipal Planning Commission for a decision.
- 3.6.5 In approving an application for a permit under this Section, the Development Authority shall adhere to the following:
 - A variance shall be considered only in cases of undue hardship or practical difficulties particular to the use, character of situation of land or building which are not generally common to other land in the same District;
 - b) There shall be no variance from the regulations prescribing use;
 - c) There shall be no variance from the regulations prescribing maximum height, floor area, or density; and
 - d) Where the issuance of a development permit for any use involves the exercise of any specified discretion of the Development Authority to relax a regulation of a District or any other regulation of this Bylaw, they shall not permit any variance from that regulation other than that contained in this Section, and the general purpose and intent of the appropriate District.
- 3.6.6 The Development Authority may impose such conditions on the approval of an application as, in their opinion, are necessary:
 - a) To uphold the intent and objectives of all statutory plans and this Bylaw; and
 - b) To ensure the orderly development of land within Whitecourt.

- 3.6.7 An applicant may be required to enter into a Development Agreement with Whitecourt to ensure that the use and development of land and buildings on a site complies with the approved comprehensive plan of development as a condition of approval of a development permit issued pursuant to the Direct Control District:
 - a) The Development Agreement may run as a caveat against the title of the parcel and serve to restrict the development of land in accordance with the approved comprehensive plan of development; and
 - b) The Development Agreement may also provide that the applicant post security in such form and amount as may be approved by Council to ensure performance with the terms of the agreement.

3.7 NOTICE OF PROPOSED DEVELOPMENT

- 3.7.1 Prior to an application being considered for a discretionary use or variance, the Development Authority may require as a condition, prior to consideration of the application, one or more of the following:
 - a) Cause a notice to be posted in a conspicuous place on the site of the proposed development not less than seven (7) days prior to the date of consideration of such an application;
 - b) Cause a similar notice to be published once in a newspaper circulating in the municipal area, at the expense of the applicant; or
 - c) Cause a similar notice to be sent by mail to all abutting landowners not less than seven (7) days prior to the date of consideration of the application.
- 3.7.2 When considering applications under Section 3.7.1 for which notices have been served, the Development Authority may afford an opportunity to any interested person to make representation on the application and shall take into account any such representations made when giving final consideration to the application.
- 3.7.3 The notice required pursuant to this Section shall state:
 - a) The proposed use of the building or site;
 - b) That an application respecting the proposed use will be considered by the Development Authority;
 - c) That any person who is deemed to be affected by, and has an objection to, the proposed use of the site may deliver to the Development Authority a written statement of their objections indicating:
 - i) Their full name and address for service of any notice to be given to them in respect of the objection; and
 - ii) The reasons for their objections to the proposed use;
 - d) The date by which objections must be received by the Development Authority; and
 - e) The date, time and place the application will be considered by the Development Authority.

3.8 NOTICE OF DECISION

- 3.8.1 All decisions on applications for a development permit shall be given in writing to the applicant.
- 3.8.2 If the Development Authority refuses an application, the notice of decision shall contain the reasons for the refusal.
- 3.8.3 When an application for a development permit is approved for a permitted use requiring a variance, a discretionary use, or a use pursuant to Section 3.8.2:
 - a) A notice shall be published in a newspaper circulating in the municipal area;
 - b) A notice shall forthwith be posted on the site of the property for which the application has been made and the use approved;
 - c) A notice shall be posted on the Town website; and
 - d) At the discretion of the Development Authority, any abutting property owners or occupants and any other parties deemed affected may also be notified.
- 3.8.4 A notice issued under Section 3.8.3 shall indicate:
 - a) The legal description and street address of the proposed development;
 - b) The date the development permit was issued;
 - c) The nature of the approval; and
 - d) The opportunities available to appeal the decision.

3.9 EFFECTIVE DATE OF PERMIT

- 3.9.1 A development permit shall come into effect:
 - a) In a Direct Control District, upon the date of its issue;
 - b) If an appeal is made, on the date that the appeal is finally determined; or
 - c) If it is issued by the Development Authority, fifteen (15) days after the date of the issue of the Notice of Decision by the Development Authority on the application for development permit.

3.10 VALIDITY OF DEVELOPMENT PERMIT

- 3.10.1 A development permit is valid unless:
 - a) The development permit is suspended or cancelled;
 - b) The development is not commenced within twelve (12) months from the date of permit issue, or carried out with reasonable diligence (unless an extension to the period has been granted by the Development Authority or Council);
 - c) Facts concerning the application or the development were not disclosed which should have been disclosed, or were disclosed falsely, at the time the application was considered; or

d) The development is not commenced within such shorter period than shown in subsection b) if the Development Authority has specified that the development permit is to remain in effect for less than twelve (12) months.

3.11 **REFUSALS**

- 3.11.1 In accordance with the Act, an application for development permit shall, at the option of the applicant, be deemed to be refused when the decision of the Development Authority is not made within forty (40) days, or any extension of that time period agreed to by the applicant, of the completed application being received by the Development Authority.
- 3.11.2 Upon refusal of an application, the Development Authority shall notify the applicant in writing of the reasons for refusal, and make the refused application available for collection to the applicant.

3.12 SUBSEQUENT APPLICATIONS

- 3.12.1 If a development permit application is refused by the Development Authority or on an appeal to the Subdivision and Development Appeal Board, the Development Officer may refuse to accept subsequent development permit applications on the same lot for the same or similar use for a period of six (6) months after the date of refusal unless, in the opinion of the Development Officer:
 - a) The reasons for refusal have been adequately addressed; or
 - b) The circumstances of the application have changed significantly.

3.13 SUSPENSION OR CANCELLATION OF DEVELOPMENT PERMITS

- 3.13.1 If, after a development permit has been issued, the Development Authority becomes aware that:
 - a) The application for the development permit contains a misrepresentation;
 - b) Facts concerning the application or the development were not disclosed which should have been disclosed at the time the application was considered; or
 - c) The development permit was issued in error.
- 3.13.2 The Development Authority may suspend or cancel the notice of decision or the development permit by notice, in writing, to the holder of the notice of decision or the development permit.
- 3.13.3 If a person fails to comply with a notice under the Act, the Development Authority or Council may suspend or cancel any existing development permit by notice, in writing, to the holder of the permit.
- 3.13.4 A person whose development permit is suspended or canceled under this Section may appeal to the Subdivision and Development Appeal Board.

3.14 TRANSFERS

3.14.1 A development permit is automatically transferable with the transfer of land between different parties.

3.15 DEVELOPER'S RESPONSIBILITY

- 3.15.1 A person to whom a development permit has been issued shall obtain, where applicable, from the appropriate authority, permits relating to building, grades, sewers, water mains, electricity and highways, and all other permits required in connection with the proposed development.
- 3.15.2 The person to whom a development permit has been issued shall notify the Development Authority, upon completion of the development for which approval has been given and which has been authorized by the issuance of the development permit.
- 3.15.3 The Development Authority may require that further to Section 3.15.2 the applicant arrange with the Development Authority for an on-site inspection before commencing construction.
- 3.15.4 The applicant shall be financially responsible during construction for any damage by the applicant's servants, suppliers, agenda or contractors to any public or private property.
- 3.15.5 The applicant shall prevent soil or debris from being spilled on public streets, lanes, and sidewalks, and shall not place soil or any other materials on abutting properties without permission in writing from abutting property owners.
- 3.15.6 Sections 3.15.4 and 3.15.5 may be enforced pursuant to the Act. Any costs incurred as a result of neglect to public property may be collected where a security or development agreement has been required pursuant to Sections 3.6.1 and 3.6.2.
- 3.15.7 The Development Authority may require a Real Property Report relating to the building for which a permit is applied.
- 3.15.8 No building or use shall be occupied or used and no change in the existing occupancy classification of a building shall be made until substantial completion has been undertaken, as determined by the Safety Codes Act and Alberta Building Codes.

4 APPEALS AND AMENDMENTS

4.1 GROUNDS FOR APPEALS

- 4.1.1 In accordance with the Act, the person applying for the permit or affected by the stop order may appeal to the Subdivision and Development Appeal Board, if the Development Authority:
 - a) Fails or refuses to issue a Development Permit to a person;
 - b) Issues a Development Permit subject to conditions; or
 - c) Issues an order under the Act.
- 4.1.2 No appeal lies in respect of the issuance of a Development Permit for a Permitted Use unless the provisions of the Land Use Bylaw were relaxed, varied or misinterpreted.

4.2 **PROCEDURE FOR APPEALS**

- 4.2.1 In accordance with the Act, an appeal to the Subdivision and Development Appeal Board is commenced by filing a notice of the appeal, containing reasons, with the board within fourteen (14) days:
 - a) In the case of an appeal made by a person referred to in Section 685(1), after:
 - i) The date on which the person is notified of the order or decision or the issuance of the Development Permit; or
 - ii) If no decision is made with respect to the application within the forty (40) day period or within any extension under Section 684, the date the period or extension expires; or
 - b) In the case of an appeal made by any other affected person, after the date on which the notice of the issuance of the permit was given in accordance with this Bylaw.
- 4.2.2 The Subdivision and Development Appeal Board must hold an appeal hearing within thirty (30) days after receipt of a notice of appeal.
- 4.2.3 The Subdivision and Development Appeal Board must give at least five (5) days' notice in writing of the hearing:
 - a) To the appellant;
 - b) To the Development Authority whose order, decision or Development Permit is the subject of the appeal; and
 - c) To those Owners required to be notified under this Bylaw and any other person that the Subdivision and Development Appeal Board considers to be affected by the appeal and should be notified.

- 4.2.4 The Subdivision and Development Appeal Board must make available for public inspection before the commencement of the hearing all relevant documents and materials respecting the appeal, including:
 - a) The application for the Development Permit, the decision and the notice of appeal; or
 - b) The order under the Act.

4.3 HEARING AND DECISION

- 4.3.1 In accordance with the Act, at a hearing, the Subdivision and Development Appeal Board must hear:
 - a) The appellant or any person acting on behalf of the appellant;
 - b) The Development Authority from whose order, decision or Development Permit the appeal is made, or a person acting on behalf of the Development Authority;
 - c) Any other person who was given notice of the hearing and who wishes to be heard, or a person acting on behalf of that person; and
 - d) Any other person who claims to be affected by the order, decision or permit and that the Subdivision and Development Appeal Board agrees to hear or a person acting on behalf of that person.
- 4.3.2 The Subdivision and Development Appeal Board must give its decision in writing together with reasons for the decision within fifteen (15) days after concluding the hearing.
- 4.3.3 In determining an appeal, the Subdivision and Development Appeal Board:
 - a) Must act in accordance with any applicable Alberta Land Surveyors' Association (ALSA) regional plan;
 - b) Must comply with the Land use policies and statutory plans and this Bylaw in effect;
 - c) Must have regard to but is not bound by the Subdivision and Development regulations;
 - d) May confirm, revoke or vary the order, decision or Development Permit or any condition attached to any of them or make or substitute an order, decision or permit of its own; and
 - e) May make an order or decision or issue or confirm the issue of a Development Permit even though the proposed Development does not comply with this Bylaw if, in its opinion:
 - The proposed Development would not unduly interfere with the amenities of the neighbourhood, or materially interfere with or affect the use, enjoyment or value of neighbouring Parcels of Land; and
 - ii) The proposed Development conforms to the use prescribed for that Land or Building in this Bylaw.

4.4 COURT OF APPEAL

- 4.4.1 Pursuant to the Act, an appeal lies to the Court of Appeal on a question of jurisdiction or law with respect to:
 - a) A decision of the Subdivision and Development Appeal Board; or
 - b) The Municipal Government Board on a decision of an appeal under the Act, an inter-municipal dispute under the Act or a subdivision appeal.
- 4.4.2 An application for leave to appeal must be filed with the Court of Appeal within thirty (30) days after the issue of the decision sought to be appealed, and notice of the application must be given to:
 - a) The Town of Whitecourt;
 - b) The Municipal Government Board or the Subdivision and Development Appeal Board; and
 - c) Any other person(s) that the judge directs.

4.5 LAND USE BYLAW AMENDMENT

Procedure for LUB Amendments

Application Requirements

- 4.5.1 A person may apply to amend this Bylaw, in writing, to the Development Authority by way of submission of the proper form. All proposed amendments to this Bylaw shall be made in accordance with the Act.
- 4.5.2 As part of the application referred to in Section 4.5.1, the Applicant must provide the following information:
 - a) Reasons in support of the application;
 - b) The use to be made of the Land that is the subject of the application; and
 - c) The method of land servicing.

Payment and Undertaking

- 4.5.3 A person making an application to amend this Bylaw for a purpose other than the clarification of an existing provision of this Bylaw shall:
 - a) Pay the Town of Whitecourt an application fee:
 - b) Undertake, in writing, to be liable for, and pay on demand, all expenses made necessary by the processing of the proposed amendment which the Town of Whitecourt may incur, whether it be enacted or not, including but not limited to map printing and reproduction costs, surveys and advertising charges; and
 - c) Sign a consent authorizing the right of entry by the Development Authority to such Lands or Buildings as may be required for investigation of the proposed amendment.

Investigation by Development Authority

- 4.5.4 Upon receipt of an application to amend this Bylaw, the Development Authority shall:
 - a) Initiate or carry out any necessary investigation or analysis of the issues involved in or related to the amendment; and
 - b) Prepare a detailed report including all maps and relevant material for Council to consider.

Procedure by Applicant

- 4.5.5 Upon receiving the preliminary advice of the Development Authority, the Applicant shall advise the Development Authority if:
 - a) The Applicant wishes the Council to proceed with the amendment as submitted by the person, or an alternative amendment proposed by the Council; or
 - b) The Applicant wishes to withdraw the application for an amendment.

Decision by Council

4.5.6 As soon as reasonably convenient, the Development Authority shall submit the proposed amendment as originally applied for, or as alternatively determined by the Applicant, as the case may be, to Council, accompanied by the report of the Development Authority and other relevant material, if any, and Council shall then consider the proposed amendment.

Council May Direct Repayment

4.5.7 If it appears that the proposed amendment is one which is applicable to and for the benefit of the Town of Whitecourt at large, or most of the persons affected in one area, or to the entire Land Use District, then Council may direct that the application fee be returned to the Applicant and that the Town of Whitecourt pay the expense which the Applicant has agreed to pay pursuant to the provisions of Section 4.5.3.

Proposed Amendments May Originate from Development Authority

4.5.8 The Development Authority may at any time, on its own motion, present for the consideration of Council any proposed amendment to this Bylaw, and the proposed amendment shall be accompanied by the report and recommendation of the Development Authority.

Amendments Proposed in Council

- 4.5.9 Council may, at any time, initiate an amendment to this Bylaw, but prior to first reading of any proposed amendment the proposal shall be referred to the Development Authority for necessary reports and recommendations. Amendment Review Process
- 4.5.10 Council may, after administrative review:
 - a) Establish the date, time and place for a Public Hearing on the proposed Bylaw amendment;
 - b) Outline the procedure to be followed by anyone wishing to be heard at the Public Hearing; and
 - c) Outline the procedure by which the Public Hearing will be conducted.
- 4.5.11 The Public Hearing shall be advertised in accordance with the Act and this Section.

- 4.5.12 Council shall hear anyone who has received the notice of Public Hearing and who is interested to speaking at the Public Hearing.
- 4.5.13 After the Public Hearing, Council may give a first, second and third reading to an application to amend this Bylaw.
- 4.5.14 Council shall review the report and recommendations and may:
 - a) Request further information;
 - b) Approve the proposed text amendment or redistricting as proposed;
 - c) Approve the proposed text amendments or redistricting with modifications within the scope of the limitations of the Act; or
 - d) Refuse the proposal.

Advertisement Requirements

- 4.5.15 The Development Authority shall provide notice of Public Hearing for the proposed Bylaw amendment in accordance with the Act.
- 4.5.16 Before first reading being given to a bylaw to amend this Bylaw, the administration shall:
 - a) Arrange for notice of the public hearing to be published in two (2) issues of a newspaper circulating in the Town, the publication date of the second issue being not less than five (5) days prior to the commencement of the Public Hearing in a manner outlined in the Act; and
 - b) Mail a notice of the public hearing to any neighbouring land owners who, in the opinion of the Development Authority, may be affected by the proposed amendment.
- 4.5.17 If the proposed amendment provides for a change of district or change of provisions of a district, mail, not less than fourteen (14) days preceding the date of the Public Hearing, notice to:
 - a) The Applicant;
 - b) The registered Owner of the Land if not the Applicant, the registered Owner of Adjacent Land;
 - c) If the subject amendment Lands are adjacent to Lands in another Municipality, notice to that Municipality; and
 - d) Any other authorities or persons who, in the opinion of the Development Authority, may be affected;
- 4.5.18 The notice of the public hearing shall contain the following information:
 - a) The date, time and place of the public hearing;
 - b) The purpose of the proposed Bylaw amendment;
 - c) That a copy of the proposed Bylaw amendment and any applicable public documents may be inspected at the Town office during regular Office hours; and
 - d) An outline of the procedure to file a petition in respect of the proposed Bylaw amendment.

Resubmission Interval

- 4.5.19 Where an application for an amendment to this Bylaw has been refused by Council, another application for the same or substantially the same amendment shall not be considered within twelve (12) months of the date of the refusal unless Council otherwise directs.
- 4.5.20 Proposed amendments to this Bylaw are subject to those requirements and procedures set out in the Act.

5 ENFORCEMENT, PENALTIES & FINES

5.1 CONTRAVENTION

- 5.1.1 A contravention is where a Development Authority finds that a Development or use of Land or Buildings is not in accordance with:
 - a) The Act or the regulations;
 - b) A Development Permit or subdivision approval; or
 - c) This Bylaw.
- 5.1.2 The Development Authority may, by notice in writing, issue to the registered Owner, the person in possession of the Land or Buildings, or the person responsible for the contravention or any or all of them:
 - a) A warning notice in accordance with Section 5.4;
 - b) A violation tag in accordance with Section 5.4.1; or
 - c) A stop order in accordance with Section 5.5.10.

5.2 **PROHIBITIONS**

- 5.2.1 No person shall contravene or permit a contravention of this Bylaw. No person shall commence or undertake a development or use that is not permitted by this Bylaw.
- 5.2.2 No person shall contravene a condition of a permit issued under this Bylaw.
- 5.2.3 No person shall authorize or do any Development that is at variance with the description, specifications or plans that were the basis for the issuance of a Development Permit. No person shall modify any description, specifications, or plans that were the basis for the issuance of any permit by a Development Officer.

5.3 **RIGHT OF ENTRY**

5.3.1 Where the Development Authority finds that a Development or use of Land or Buildings is not in accordance with the Act, this Bylaw or a Development Permit the Development Authority may take such action as specified in the Act.

5.4 WARNING NOTICES

5.4.1 A Designated Officer may issue a written warning notice outlining the nature of the violation, corrective measures that may be taken, and the deadline for corrective measures.

5.5 VIOLATION TAGS

- 5.5.1 A Designated Officer shall be authorised and empowered to issue a violation tag to any person who the Designated Officer has reasonable and probable grounds to believe it has contravened any provision of this Bylaw.
- 5.5.2 A violation tag may be served:
 - a) Personally to the person; or
 - b) Mailed, by registered post to the address shown on a certificate of title for the Lands on which the contravention is alleged to have occurred.
- 5.5.3 The violation tag shall be in a form approved by the Chief Administrative Officer and shall state:
 - a) The name of the person to whom the violation tag is issued;
 - b) A description of the offence and the applicable Bylaw Section(s);
 - c) The appropriate penalty for the offence as specified in Section 5.8;
 - d) That the penalty shall be paid within fourteen (14) days of the issuance of the violation tag in order to avoid prosecution; and
 - e) Any other information as may be required by the Chief Administrative Officer.
- 5.5.4 The violation tag may require a person to appear in court without the alternative of making a voluntary payment.
- 5.5.5 Where a contravention of this Bylaw is of a continuing nature, further violation tags may be issued by a Designated Officer.
- 5.5.6 A person to whom a violation tag has been issued may pay the penalty specified on the violation tag and if the amount is paid on or before the required date, the person will not be prosecuted for the offence.
- 5.5.7 Where a violation tag has been issued and the penalty specified on the violation tag is not paid within the prescribed time, a Designated Officer is hereby authorised and empowered to issue a violation tag pursuant to the Provincial Offences Procedure Act.
- 5.5.8 Notwithstanding Section 5.5.7, a Designated Officer may immediately issue a violation tag to any person whom the Designated Officer has reasonable and probable grounds to believe has contravened any provision of this Bylaw.
- 5.5.9 A violation tag issued with respect to a contravention of this Bylaw shall be preserved upon the person responsible for the contravention in accordance with the Provincial Offences Procedure Act.
- 5.5.10 When a clerk in the Court records the receipt of a voluntary payment pursuant to this Bylaw and the Provincial Offences Act, the act of recording receipt of that payment constitutes acceptance of the guilty plea and also constitutes a conviction and the imposition of a fine in the amount of the specified penalty. Stop Orders
- 5.5.11 Pursuant to the Act, if a Development Authority finds that a Development or use of Land or Buildings is not in accordance with this Bylaw or a Development Permit or subdivision approval the Development Authority may act under Section 5.5.12.

- 5.5.12 If Section 5.5.11 applies, the Development Authority may, by written notice, order the Owner, the person in possession of the Land or Building or the person responsible for the contravention, or any or all of them, to:
 - a) Stop the Development or use of the Land or Building in whole or in part as directed by the notice;
 - b) Demolish, remove or replace the Development; or
 - c) Carry out any other actions required by the notice so that the Development or use of the Land or Building complies with this Bylaw, a Development Permit or a subdivision approval, within the time set out in the notice.

5.6 APPEAL TO STOP ORDERS

5.6.1 A person named in a stop order may appeal to the Subdivision and Development Appeal Board in accordance with the Act and Part 4.

5.7 ENFORCEMENT OF STOP ORDERS

- 5.7.1 Pursuant to the Act, if a person fails or refuses to comply with a stop order or an order of the Subdivision and Development Appeal Board, the Municipality may enter on the Land or Building and take any action necessary to carry out the order.
- 5.7.2 A Municipality may register a caveat under the Land Titles Act in respect of an order referred to in Section 5.7.1 against the certificate of title for the Land that is the subject of the order.
- 5.7.3 If a Municipality registers a caveat under Section 5.7.2, the Municipality must discharge the caveat when the order has been complied with.
- 5.7.4 Costs and expenses incurred in carrying out the order may be placed on the tax roll for the subject property and shall be collected in the same manner as property taxes.

5.8 **OFFENCES AND PENALTIES**

- 5.8.1 Any person who fails or contravenes any provision of this Bylaw is guilty of an offence and, in addition to all costs incurred by the Town of Whitecourt pursuant to Section 5.7, is liable upon conviction to:
 - a) A fine of \$250.00 for a first offence;
 - b) A fine of \$500.00 for a second offence;
 - c) A fine of \$1,000.00 for a third or subsequent offence; and
 - d) Imprisonment for up to six (6) months for any default in payment of fines.
- 5.8.2 Payment of a fine does not release the offender from the requirement to comply with this Bylaw.
- 5.8.3 In the case of an offence that is of a continuing nature, a contravention constitutes a separate offence in respect of each day or part of a day, on which the offence continues and any person guilty of such an offence is liable to a fine in an amount not less than that established by this Bylaw for each such separate offence.

6 SITE PROVISIONS

6.1 ESTABLISHMENT OF SITE PROVISIONS

6.1.1 Site provisions shall be set forth in Part 6 of this Bylaw.

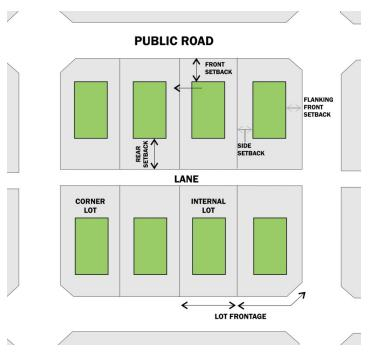


Figure 6.1.1 Site Standards

6.2 ACCESS TO BUILDINGS AND UTILITIES

- 6.2.1 Sites shall be so designed that, in the opinion of the Development Authority, appropriate access for firefighting equipment is afforded to all buildings.
- 6.2.2 Any building used as an apartment shall provide adequate firefighting equipment access as required by Alberta Building Code.
- 6.2.3 A lane or lanes for the purpose of permitting the access of firefighting equipment to all major access points of shopping centre buildings and to all fire risk utilities on the shopping centre site shall be provided, and no permanent structures or vehicular parking may be permitted thereon.
- 6.2.4 In the case of industrial, commercial, multiple family, or public or quasi-public sites, distance from a fire hydrant, postal box, or above ground utility fixture and any driveway or access point shall be a minimum of 3.0m. In the case of single detached dwelling sites the distance from a fire hydrant, postal box, or above ground utility fixtures and any driveway or access point shall be a minimum of 1.83m.

6.3 **BUILDING HEIGHT**

- 6.3.1 If the height of a building is required to be measured or determined it shall be measured by calculating the vertical distance between the natural grade, or average natural grade in the case of a sloping grade, and the highest point of the building as determined under Section 6.3.
- 6.3.2 In determining the highest point of a building, the following structures shall not be considered to be part of the building: an elevator housing, mechanical housing, roof stairway entrance, ventilation fans, skylight, steeple, smokestack, parapet wall, flagpole or similar device not structurally essential to the building.
- 6.3.3 Single detached and duplex dwellings shall not exceed 12.0m in height.

6.4 **CORNER AND DOUBLE FRONTING SITES**

- 6.4.1 In all Districts, a site abutting onto two or more streets shall have a front yard on each street in accordance with the front yard requirements of this Bylaw.
- 6.4.2 In all cases, the location of buildings on corner sites shall be subject to approval of the Development Authority who may at their discretion, relax the front yard setback requirements taking into account the location of existing abutting buildings or the permitted setback on abutting sites where a building does not exist, and having regard for Section 3.6 of this Bylaw.

6.5 DESIGN, CHARACTER AND APPEARANCE OF BUILDINGS

6.5.1 The purpose of this Section is to provide the Town with controls to ensure the good and compatible design, character and appearance of buildings throughout the Town.

General

- 6.5.2 The quality of exterior treatment and design of all buildings shall be to the satisfaction of the Development Authority.
- 6.5.3 To the extent as is reasonably feasible, sites should be designed to maximize the use of permeable surfaces and walkways, minimize paving, and provide natural shading of buildings and paved areas with trees and other landscape features to minimize the heat island effect and maximise passive solar design.
- 6.5.4 Pursuant to Section 6.5.2, the Development Authority shall consider the following when reviewing development proposals in all Districts:
 - a) The design, character and appearance of all buildings must be compatible with any other buildings existing in the vicinity, unless the building is setting a new standard of design and character for the land use District or a particular location of it;
 - b) The design of the building must be consistent with the purpose of the land use District in which it is located; and
 - c) The building shall comply with any provisions of a statutory plan which sets out specific guidelines as to the design, character, appearance or building materials to be used within a District or area.

Downtown

- 6.5.5 The following regulations shall apply to the design and appearance of buildings in Downtown land use Districts:
 - a) New developments shall be encouraged to provide public art within the site or incorporate it into the building façades to the satisfaction of the Development Authority;
 - b) The buildings should be designed to zero lot lines along side lot lines;
 - c) Property owners may enter into an agreement with the Town to allow the use of their front setback for improvements such as tree planting, additional sidewalk or other streetscape initiative that meet the Whitecourt Vitalization Plan. Setbacks that do not contribute to the Whitecourt Vitalization Plan shall be designed to accommodate a variety of outdoor activities such as patio, seating areas and public art that may improve the quality of the public realm; and
 - d) Additions and alterations to the existing buildings should be:
 - i) Compatible with the existing character of adjacent properties;
 - ii) In conformance with the development regulations of the relevant land use district as well as general and specific regulations of this Bylaw; and
 - iii) In conformance with the Whitecourt Vitalization Plan.

Residential Neighbourhoods

- 6.5.6 The design and appearance of buildings in residential land use districts should be in accordance with the following policies:
 - a) Buildings shall provide a variety of materials and colours to avoid a monotonous streetscape;
 - b) Buildings shall provide a variety of roof lines and building articulation to create visual interest and sense of place; and
 - c) Buildings shall be designed with entrance areas fronting the public street. Entrances shall utilize a variety of architectural treatments such as steps, porches, canopies, enhanced doorways to contribute positively to the neighbourhood image.

Highway Commercial Corridor

- 6.5.7 Buildings and structures in the Highway Commercial Corridor should be designed so as to:
 - a) Complement and be compatible with adjacent development;
 - b) Provide interesting façades, generally avoiding blank walls;
 - c) Provide special architectural and design treatment for all street frontages and conform with the Whitecourt Vitalization Plan;
 - d) Provide appropriate transitions in height, scale and massing to adjacent lower density residential sites; and
 - e) Provide highly visible, barrier-free entrances with direct access from pedestrian walkways and sidewalks.

Industrial

- 6.5.8 Industrial sites in business industrial areas should provide loading and outdoor storage areas at the rear of the building or screened from public roadways to the satisfaction of the Development Authority.
- 6.5.9 Industrial buildings shall include a vertical articulation in the front facing façade at regular intervals and break the building façade by using methods such as recesses, projections and similar architectural treatment, to the satisfaction of the Development Authority.

6.6 DWELLING UNITS ON A PARCEL

- 6.6.1 Except as otherwise provided under this Section, there shall only be one dwelling unit per lot.
- 6.6.2 Section 6.6.1 does not apply to:
 - a) Buildings designed for, or divided into, two or more dwelling units and located in a land use District which permits such multiple family dwellings;
 - b) Dwellings containing secondary suites;
 - c) Dwellings that are located within an approved manufactured home park; or
 - d) A building as defined in the Condominium Property Act that is the subject of a condominium plan to be registered in a Land Titles Office under the Act, and has been approved by the Town.

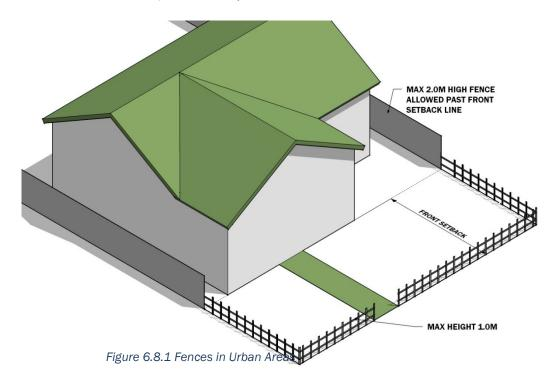
6.7 EXCAVATION, STRIPPING AND GRADING

- 6.7.1 For the purpose of this Section, excavation shall mean excavation other than for construction or building purposes, including but not limited to, sand and gravel mining, material stripping, and construction of artificial bodies of water.
- 6.7.2 An applicant for a development permit for the excavation, stripping or grading of land, which is proposed without any other development on the same land, shall include with the application the following information:
 - a) Location of the lot, including the municipal address, if any, and legal description;
 - b) The area of the lot on which the development is proposed;
 - c) The type of excavation, stripping or grading proposed, showing the dimensions of the operation or the area of the land and depth to which the topsoil is to be removed;
 - d) Location on the lot where the excavation, stripping or grading is to be made;
 - e) The condition in which the area of excavation, stripping or grading is to be left when the operation is complete or the use of the area from which the material is removed; and
 - f) A grading or drainage plan, if applicable.
- 6.7.3 Where material is removed as a commercial loading operation:
 - a) A development permit issued by the Development Authority shall be required prior to the removal of any material, and

- b) Conditions of permit approval shall require that a minimum coverage of topsoil, 0.2m in depth, shall be left over the area of removal, and that conservation measures of seeding the removal area to grass or legume mixture be carried out within an effective period of time.
- 6.7.4 Where, in the process of development, areas require leveling, filling, or grading, the topsoil shall be removed before work commences, stockpiled, and replaced following the completion of the work.
- 6.7.5 Where certain commercial or industrial developments are concerned, replacement of topsoil may not be necessary. However, topsoil shall be removed prior to permanent construction, paving or graveling operations in areas for loading zones, display or parking lots, access drives and other similar uses.

6.8 FENCES AND HEDGES

- 6.8.1 In any District, except as herein provided, no fence shall be constructed or hedge allowed to grow that is:
 - a) Higher than 2.0m for the portion that does not extend beyond the foremost portion of the principal building on the site;
 - b) Higher than 1.0m for the portion that extends beyond the foremost portion of the principal building on the site, except for residential property flanking arterial roads where fences may be constructed to a maximum of 1.8m in height, provided adequate sight lines are maintained; or
 - c) Higher than 1.0m:
 - i) In the case of corner sites, within the sight triangle of the site, regardless of whether or not a corner cut-off has been taken; or
 - ii) In the case of other sites with more than one yard facing onto a street, unless approval of the Development Authority has been obtained.



- 6.8.2 In the case of drive-through businesses, car washing establishments, service stations and gas bars, landscaping shall be provided and maintained to the satisfaction of the Development Authority. Solid fences shall be provided at least 1.5m in height and no higher than 2.0m abutting to residential areas.
- 6.8.3 Notwithstanding Subsection 6.8.1, the Development Authority shall determine the maximum height of a fence in an Industrial or Urban Reserve District. Where a fence has been permitted to be higher than 2.0m in any Industrial or Urban Reserve District, no barbed wire fences shall be permitted below a height of 2.0m. This requirement may be relaxed by the Development Authority in an area where residences would not be in close proximity to the fence proposed.
- 6.8.4 Electrification of fences is not permitted.
- 6.8.5 Barbed wire fences are not permitted in residential Districts.
- 6.8.6 Fence or hedge height shall be measured from the design grade approved by the Town of Whitecourt, and include the height of retaining walls supporting the fence or hedge.

6.9 LANDS SUBJECT TO FLOODING OR NEAR SLOPES

- 6.9.1 Notwithstanding the District Regulations, a proposed development located within the flood Hazard Area, as defined by the Whitecourt Floodplain Study, produced by Alberta Environment and Sustainable Resource Development, and as amended from time to time, shall be flood-proofed by design or elevation to the 1:100 year flood level.
- 6.9.2 Development of buildings or structures shall be prohibited within all Floodways.
- 6.9.3 In reviewing applications for developments within the flood Hazard Area, the Development Authority shall ensure the proposed development conforms to the following criteria:
 - a) Storage and temporary uses may be permitted in the flood Hazard Area;
 - All building openings, and electrical and mechanical equipment shall be located a minimum of 0.5m above the 1:100 year flood level;
 - c) Residential or institutional uses where the inhabitants would be exposed to significant safety risk if involved in an emergency evacuation situation, shall not be permitted;
 - Notwithstanding the District Regulations, commercial and industrial uses may be permitted where the owner or developer has raised the site or otherwise flood-proofed the area or structure to be developed; and
 - e) Developments with respect to uses including storing or handling chemical, hazardous or toxic substances shall not be permitted to be located in the flood Hazard Area, unless the site has been raised 0.5m above the 1:100 year flood level.
- 6.9.4 Notwithstanding the District Regulations, no development shall be permitted within 20.0m from the top or bottom of the escarpment bank, as defined by the critical slope contours in the Whitecourt Municipal Development Plan-Constraints Map, or from any steep slope where the grade exceeds 15%. The Development Authority may at their discretion reduce or increase the setback requirements subject to a detailed geotechnical and slope stability study prepared by a professional engineer.

6.9.5 The Development Authority, at their discretion, may require the applicant to enter into a development agreement or save harmless agreement with the Town, relieving the Town of responsibility for any damage to or loss of the development caused by flooding, subsidence or erosion.

6.10 LANDSCAPING AND SITE GRADING

- 6.10.1 All required landscaping and planting must be carried out to the satisfaction of the Development Authority within one (1) year of building completion or occupancy, whichever occurs first.
- 6.10.2 Any portion of a site area not occupied by buildings or parking/storage areas shall be landscaped. Landscaping may consist of hard landscaping or soft landscaping, or some combination of them.
- 6.10.3 Where landscaping is required pursuant to the regulations of a medium or high density residential land use District or a non-residential land use District, the applicant shall provide a detailed landscape plan. The developer may incorporate the required landscaping plan on the site plan, including:
 - a) Common names of trees and shrubs;
 - b) Location of trees and shrubs;
 - c) Number of trees and shrubs;
 - d) Landscape details specifying the mixture of coniferous and deciduous trees and shrubs designed to provide landscape enhancement for year-round effect; and
 - e) Required landscaped areas not covered by seed/sod which may include, in combination with shrubs/flowers, any or all of the following:
 - i) Mulch beds consisting of landscaping fabric and mulch with a minimum depth of 5.0cm;
 - "Rip-rap" rock beds consisting of landscaping fabric and rock with a diameter of not less than 10.0cm;
 - "Crushed rock" consisting of landscaping fabric and rock with a diameter of 2.5cm or less;
 - iv) Paving stones/stamped asphalt or concrete for walkways or outdoor eating areas may be considered for up to 50% of the required landscaped area; or
 - v) Raised planters constructed with concrete, concrete blocks or wood with a height of not less than 0.6m or flower boxes attached to the building/structure;
 - vi) The Development Authority may require that the landscape plan be prepared by a landscape architect or technologist.
- 6.10.4 If a landscaped screening buffer is required abutting to a residential use, the landscaped buffer:
 - a) Shall be a minimum of 3.0m in width;
 - Shall include a mix of deciduous and coniferous trees with at least 60% of these trees being coniferous;
 - c) Shall include trees which are at least 6.0m high at maturity; and

- d) May include shrubs in addition to trees provided that the shrubs are at least 1.8m high at maturity.
- 6.10.5 Residential lots with single detached or duplex dwellings shall have at least one (1) tree located within the front setback.
- 6.10.6 Minimum landscape requirements for multiple family dwelling developments are as follows:
 - a) One (1) tree for each 35.0m² and one (1) shrub for each 15 m² of required setback area at grade;
 - b) The number of required trees may be reduced, up to 50%, by replacing each tree with two shrubs;
 - c) At least 25% of required trees shall be within the front setback area and these trees shall not be replaced by shrubs;
 - d) Any parking lot that has eight or more parking stalls and is visible from an adjoining site, shall have perimeter planting; and
 - e) Provide landscaped parking areas as outlined in section 6.10.8.
- 6.10.7 Minimum landscape requirements for commercial and industrial developments are as follows:
 - a) One (1) tree for each 100 m² and one (1) shrub for each 15m² of required setback at grade;
 - b) The number of required trees may be reduced, up to 50%, by replacing each tree with two shrubs;
 - c) At least 25% of required trees shall be within the front setback and these trees shall not be replaced by shrubs; and
 - d) Outdoor storage area in industrial districts shall be appropriately screened from public roadways to the satisfaction of the Development Authority using a variety of techniques such as building orientation, landscape or architectural elements.
 - e) Provide landscaped parking areas as outlined in section 6.10.8.
- 6.10.8 Minimum landscaping requirements for parking areas in multiple family dwelling, commercial and industrial developments are as follows:
 - a) A minimum 2.0m² of landscaped open space shall be provided for each off-street parking stall. The required landscaping should consist primarily of tree planting, and should be located in multiple locations across the parking area so as to provide shade, visual relief and break up large areas of parking into smaller cells; and
 - b) Parking lots shall be landscaped by the planting of trees in the amount of at least one tree for every 185m² of paved surface. The trees shall be of a type and size approved by the Development Authority. Trees required shall be located within the parking area in locations where visibility for the safe movement of persons and traffic is not impaired.
- 6.10.9 Minimum landscaping requirements for institutional developments shall be established at the discretion of the Development Authority.

- 6.10.10 Existing vegetation shall be preserved and protected unless removal is demonstrated, to the satisfaction of the Development Authority, to be necessary or desirable to efficiently accommodate the proposed development. Trees and shrubs preserved on the site may, at the discretion of the Development Authority, be credited to the total landscaping requirements.
- 6.10.11 All planting shall be installed to the finished grade. Where this is not practical in the opinion of the Development Authority, planters may be used. Such planters shall be of adequate design, having sufficient soil capacity and insulation to promote healthy growth.
- 6.10.12 Landscaping that extends onto municipal property shall be to the satisfaction of the Development Authority in accordance with the approved landscape plan. Hard landscaping on public property may be considered in areas which are neither residential nor industrial subject to Development Agreement outlining the conditions for landscape maintenance to be undertaken by the applicant to the satisfaction of the Development Authority.

Public Lands and Town Boulevards

- 6.10.13 Notwithstanding Section 6.10.12, the owner of a lot shall develop the boulevard abutting the lot by excavating, backfilling, leveling or consolidating to final grade, and seed or perform other works that may be necessary to develop a turf boulevard, with all work entirely at the owner's expense.
- 6.10.14 Any development, planting or other development not authorized by a development permit shall be done at the risk of the owner of the property adjacent to the public boulevard. Any damage to municipal services caused by the growth, removal or maintenance of such development shall be the responsibility of the owner.

Drainage

- 6.10.15 All sites shall be graded to direct surface drainage to public parks, reserves, boulevards, ditches, or roads, in accordance with the grade information provided by the land developer. Where drainage along property lines is provided within or outside of easements (lots backing onto each other), the design grades shall be maintained and drainage courses not obstructed.
- 6.10.16 The building grade (garage entry/top of fill) shall be set at the minimum setback from front and side property lines. Ground level shall slope down to the side property line from these points at a minimum 2%. The slope of ground along the property line to the design corner elevations shall be continuous, without breaks or changes in slope.
- 6.10.17 If it is not possible for an owner to meet the designed grades, or the owner chooses to deviate from the design grading, it is the owner's responsibility to ensure the changes are made within his property, subject to the approval of the Development Authority and without adversely affecting abutting property. Retaining walls or special sloping are the responsibility of the party deviating from design grade.
- 6.10.18 All multiple family dwelling, commercial and industrial lots must be designed to release storm water at pre-development rates unless pre-engineered at the subdivision stage.

Securities

- 6.10.19 Development that requires landscaping, site grading or hard surfacing pursuant to this Bylaw shall provide security by a letter of guarantee, an irrevocable letter of credit, or cash in the amount of:
 - a) 100% between the property line and back of curb of the estimated landscaping costs for multiple family dwelling, commercial and industrial development. The amount shall be based on two (2) or more quotes to be provided by the Applicant.

- 6.10.20 The security may be used by the Town of Whitecourt to undertake the following:
 - a) Required landscaping if it is not completed within one year of the date of building completion or occupancy, whichever comes first; and
 - b) Hard surfacing of a residential driveway connecting to a street; and
 - c) Any other required hard surfacing or site grading.
- 6.10.21 If the security collected is insufficient to cover the cost of the work the deficiency shall be a debt due from the property owner to the Town of Whitecourt.
- 6.10.22 The security shall be released to the developer, upon written request, once an inspection of the site demonstrates to the satisfaction of the Development Authority that the landscaping has been well maintained and is in a healthy condition after completion of the landscaping. The inspection shall take place within two weeks of the date of the written request.

6.11 **OBJECTIONABLE ITEMS IN YARDS**

- 6.11.1 No person shall keep or permit in any part of a yard in any residential District any dismantled or wrecked vehicle.
- 6.11.2 No person shall keep or permit in any part of a yard in any District:
 - a) Any object or chattel which, in the opinion of the Development Authority, is unsightly or tends to adversely affect the amenities of the District, or
 - b) Any excavation, storage or piling up of materials required during the construction stage unless all necessary safety measures are undertaken, and the owner of such materials or excavations assumes full responsibility to ensure the situation does not prevail any longer than reasonably necessary to complete a particular stage of construction work.
- 6.11.3 In commercial and multi-family residential Districts, garbage shall be stored in weatherproof containers, screened from abutting sites and public thoroughfares to the satisfaction of the Development Authority, and shall be in a location easily accessible for pickup.

Recreational Vehicles

- 6.11.4 From April 1st to October 31st inclusive, on a residential site, one recreational vehicle may be parked on a driveway in the front yard or, in the case of a corner lot, in a side yard, provided that no portion of the recreational vehicle projects onto or over, the interior edge of the sidewalk or curb.
- 6.11.5 From November 1st to March 31st, on a residential site, one recreational vehicle may be stored on site provided that no portion of the recreational vehicle is located within 6.1m of the front property line.

6.12 ON-SITE AND OFF-SITE SERVICES AND IMPROVEMENTS

6.12.1 Where any on-site services or improvements, or any off-site local improvements are required to service a proposed development, a person shall not begin the excavation for the foundation nor commence the development until a development permit has been granted.

TOWN OF WHITECOURT

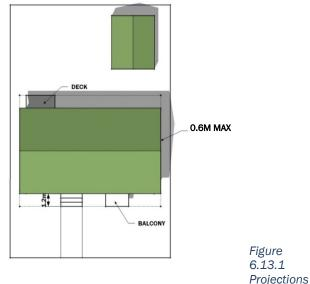
6.12.2 No development permit shall be issued for a development to be served by private sewer and water systems until the systems have been approved by the appropriate Municipal and Provincial authorities having jurisdiction.

6.13 POLLUTION CONTROL

- 6.13.1 In any District, no storage, use of land, or development may be undertaken which would, in the opinion of the Development Authority:
 - a) Unduly interfere with the amenities of the District;
 - Materially interfere with or affect the use, enjoyment or value of neighbouring properties, by reason of excessive noise, smoke, steam, odor, glare, dust, vibration, refuse matter, or other noxious emissions or containment of hazardous materials; or
 - c) Pollute or contaminate the site.

6.14 **PROJECTIONS OVER YARD**

- 6.14.1 On a lot in a residential land use District, components of the principal building supported by cantilever and less than 2.5m wide including balconies, sills, canopies, eaves, chimneys, open verandas, unenclosed steps, raised decks, or other protrusions may project:
 - a) Into a required front or rear yard a maximum of 1.2m; or
 - b) Into a required side yard, a maximum of 0.6m, provided that the protrusion does not interfere with any required vehicle access.



- 6.14.2 In any land use District, the eaves of an accessory building may project into any required side or rear yard a maximum of one half the width of the required yard, or 0.5m, whichever is less.
- 6.14.3 On a lot in a commercial land use District, the parts of and attachments to a principal building which may project over or onto a front, side or rear yard are:
 - a) A canopy or extension over a front yard or side yard if the projection complies with the sign regulations contained in Section 9; and
 - b) A canopy or extension over a rear yard if the projection is at least 4.0m above the surface of the yard and does not obstruct the normal use of the yard (setback of District).

6.15 PUBLIC UTILITY BUILDINGS AND EASEMENTS

- 6.15.1 Notwithstanding other regulations in this Bylaw, a person erecting a public utility facility or placing utility equipment on a site shall cause it to be placed in a location and with yard setbacks, which are satisfactory to the Development Authority.
- 6.15.2 Utility lots, utility buildings and publicly owned buildings may be permitted in any District except as specifically regulated elsewhere in this Bylaw, and must comply with the specific landscaping requirements for that District.
- 6.15.3 Subject to the conditions of a utility easement, no permanent structure other than a fence shall be constructed or placed on that utility easement unless:
 - a) In the opinion of the Development Authority the said structure does not restrict access to the utility easement for the purpose of installation and maintenance of the utility; and
 - b) Written consent has been obtained from the person for whose use the easement has been granted.

6.16 **RELOCATION OF BUILDINGS**

- 6.16.1 Unless the Development Authority approves the placement or alteration of a building, no person shall:
 - a) Place on a lot a building which has previously been erected or placed on a different lot; or
 - b) Alter the location on a lot of a building, which has already been constructed on that lot.
- 6.16.2 An approval shall not be granted under Section 6.16.1 unless the Development Authority is satisfied that:
 - a) The placement or location of the building would meet the requirements of this Bylaw; and
 - b) The building and the lot meet the requirements Bylaw and the land use District in which it is proposed to be located.
- 6.16.3 All buildings shall be of a permanent construction, except in Districts, or as otherwise specified, which would permit buildings or dwellings of a temporary nature.

6.17 ZERO SIDE YARD DEVELOPMENTS

- 6.17.1 Where developments are proposed which are permitted to have a zero side yard, the regulations of this Section and the regulations of the land use district in which the development is proposed shall apply.
- 6.17.2 Prior to the approval of any zero side yard development, plans showing grading and drainage on abutting sites must be submitted and must be deemed acceptable to the Development Authority.
- 6.17.3 Easements are required where a zero side yard is permitted, on the site abutting that side yard for the maintenance of all principal and accessory buildings, and for any overhang of principal or accessory buildings onto that abutting site. The Development Authority may require that an easement plan be registered in addition to the normal plan of subdivision.

- 6.17.4 Where an accessory building is permitted to have a zero side yard abutting a lot, the applicant will be responsible for the negotiation and registration of any easements required pursuant to Section 6.17.3 prior to the issuance of a development permit for the zero side yard development proposal.
- 6.17.5 Where a plan is accepted for a zero side yard project or zero side yard site, and where that plan indicates the location or alternative locations for future accessory buildings (including garages) on the site, easements required under Section 6.17.3 shall be provided for all possible alternative future locations of accessory buildings at, or prior to, the time of the development of the principal building.
- 6.17.6 Section 6.17.3 does not apply where abutting owners are permitted pursuant to this Bylaw to construct attached dwellings, principal buildings or accessory buildings (including garages) which are attached at the lot boundary or which will abut each other at the lot boundary.Side Yard Setbacks shall be:
 - a) Zero for one side, except where a lot in which the principal or accessory buildings are permitted to have a zero side yard abuts another land use district, in which case the minimum side yard setback from the boundary of the abutting district shall be 1.5m;
 - b) 3.0m except that where a parking space is provided in the required side yard and abutting to a zero side yard of another unit, the minimum side yard setback where the parking space is provided shall be 3.5m; and
 - c) No part of any structure or building shall be erected within 5.0m of the street boundary flanking the front yard of a zero side yard lot.

7 SPECIAL LAND USE PROVISIONS

7.1 ESTABLISHMENT OF SPECIAL LAND USE PROVISIONS

7.1.1 Special land use provisions shall be set forth in Part 7 of this Bylaw.

7.2 ACCESSORY BUILDINGS AND STRUCTURES

- 7.2.1 Where a structure is attached to the principal building on a site by a roof, an open or enclosed structure, it is to be considered a part of the principal building and not as an accessory building.
- 7.2.2 Ground-level decks are exempt from this section.
- 7.2.3 Regulations for accessory structures in Residential Districts shall be as follows:
 - a) An accessory building shall not exceed one storey nor 5.5m in height from the inside wall grade to the top of the roof;
 - b) The combined coverage of all accessory buildings shall not exceed the coverage of the principal building, nor shall the combined area of attached garages and accessory buildings exceed 85.0m² or 80% of dwelling floor area, whichever is greater; and
 - c) Unless otherwise provided in this Bylaw, accessory buildings shall be located:
 - i) A minimum of 2.0m from any dwelling or attachment to a dwelling;
 - No closer to the front property line than the front line of the dwelling (detached front garages or carports shall not encroach on any required front yard, and shall be a minimum of 1.5m from any side property line);
 - iii) No closer than 1.0m to any side or rear property line (excepting where an agreement exists between the owners of abutting properties to build their accessory buildings centered on the property line, with a suitable fire separation, as provided in the Alberta Building Code) for buildings that do not exceed a height of 4.0m provided there is not any encroachment on any required easement. For buildings in excess of 4.0m in height, the side yard setback shall be increased to 1.5m;
 - iv) At the discretion of the Development Authority, on a zero side yard setback, provided they are located on the same zero side yard as the principal buildings, and provided the provisions under Section 6.17 are adhered to; and
 - v) At the discretion of the Development Authority, on a zero side or rear yard setback provided that the structure is not more than 1.8m high, not larger than 10.0m², and is no closer to the front property line than the front line of the dwelling.
- 7.2.4 Accessory buildings shall not be used as dwellings.

TOWN OF WHITECOURT

7.2.5 In all other Districts, the provisions for accessory buildings and structures will be at the discretion of the Development Authority unless otherwise provided for in this Bylaw.

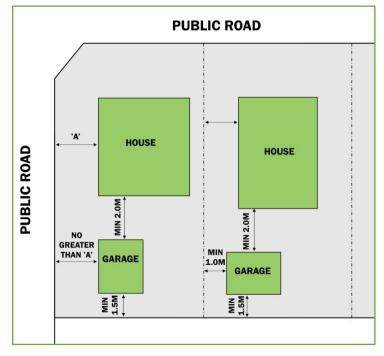


Figure 7.2.1 Siting of Accessory Buildings

7.3 ASSESSMENT OF RISK FOR INDUSTRIAL AND COMMERCIAL ACTIVITIES

- 7.3.1 When an application for a Development Permit is for an activity that involves the use or storage of hazardous substances, the Development Authority may require the application to contain an Assessment of Risk prepared by an environmental professional such as an engineer, biologist, planner, geologist or hydrogeologist, and the Development Authority may impose any conditions necessary to mitigate the risks associated with the use or storage of hazardous substances identified in the assessment. The Assessment of Risk shall:
 - a) Identify hazardous substances and their quantities;
 - b) Estimate the expected frequency of the occurrence of a hazardous event;
 - c) Assess the possible consequences of such an event; and
 - d) Demonstrate how the proposed facility and operations shall contribute to the following risk management objectives:
 - Risk reduction at source (siting of facilities, modifications to processes, conformity to legislation e.g. the Safety Codes Act, the Dangerous Goods Transportation and Handling Act, monitoring, technical changes, training, etc.);
 - ii) Risk reduction through land use planning around industrial sites and pipeline and dangerous goods corridors;

- iii) Emergency preparedness;
- iv) Emergency response;
- v) Risk communication and public participation; and
- vi) Identify and recommend risk-based separation distances and other mitigation measures to reduce risk.
- 7.3.2 At the discretion of the Development Authority, the applicant applying for a use pursuant to this Section shall provide an approved site plan from the appropriate Provincial agencies prior to a development permit being issued.
- 7.3.3 Prior to the submission of a permit application for an Explosives Manufacturing and Storage use the applicant must:
 - Submit an Environmental Assessment (EA) to Natural Resource Canada's Explosives Regulatory Division (ERD); and
 - b) Provide the required license from Natural Resource Canada's ERD.
- 7.3.4 Notwithstanding the District Regulations and previous Sections of this Bylaw, industrial and commercial uses which manufacture, store, handle, distribute or dispose of explosives and chemical materials or products shall not be located on sites, which in the opinion of the Municipal Planning Commission, would be considered unsafe or may unduly interfere with, or affect the use, enjoyment or value of neighbouring properties, by reason of the storage or containment of the product, or the potential release of the product.

7.4 DAY CARE, FAMILY CARE AND ASSISTED LIVING FACILITIES

- 7.4.1 In reviewing an application for a Day Care, Family Care or Assisted Living Facility, the Development Authority shall, among other factors, consider if the development would be suitable for the site, taking into account, potential traffic generation, proximity to park, open space or recreation areas, isolation of the proposed site from residential uses, buffering or other techniques designed to limit any interference with other uses, or the peaceful enjoyment of neighbouring properties, and consistency in terms of intensity of use with other development in the area. The Development Authority will also consider if the proposed use will materially interfere with or affect the value of neighbouring properties.
- 7.4.2 Notwithstanding any other provisions contained in this Bylaw, Day Care, Family Care or Assisted Living Facilities shall not be located closer than 150.0m from one another.

7.5 DRIVE-THROUGH BUSINESSES

- 7.5.1 Notwithstanding the District regulations, drive-through businesses shall not be located on sites, which in the opinion of the Development Authority, would be considered unsafe in terms of vehicle circulation, access and egress from the site.
- 7.5.2 Minimum front yard setback requirements shall be as prescribed for the District in which the building is located, but in no case shall be less than 3.0m.

Site and Building Regulations

- 7.5.3 All parts of the site to which vehicles may have access shall be hard surfaced if accessed from a paved public road or lane, and drained to the satisfaction of the Development Authority.
- 7.5.4 Fencing and landscaping requirements shall be as specified under Sections 6.9 and 6.10 of this Bylaw.
- 7.5.5 Where a drive-through business is located abutting to a residential District, screening shall be provided to the satisfaction of the Development Authority.
- 7.5.6 All queuing spaces shall be a minimum of 6.5m long and 3.0m wide. Queuing lanes shall provide sufficient space for turning and maneuvering and not interfere with parking or access.
- 7.5.7 The on-site layout of vehicle circulation patterns shall be to the satisfaction of the Development Authority.
- 7.5.8 Any lighting proposed to illuminate the site shall be located and arranged so that all direct rays of light are directed upon the site only and not on any abutting residential Districts.

7.6 GAS BARS, SERVICE STATIONS AND BULK FUEL STATIONS

7.6.1 Notwithstanding the District Regulations, a use pursuant to this Section shall not be located on sites, which, in the opinion of the Development Authority, would be considered unsafe in terms of vehicle circulation, and access to and egress from the site.

Table 7.6.1 Minimum Site Area

Use	Site Area
Gas Bar including Convenience Store	1,200 m ²
Service Station including Convenience Store	1,500 m²
Gas Bar/Service Station including Car Wash	2,700 m²
Where a Service Station or Gas Bar forms part of a Shopping Centre, the area containing the Service Station or Gas Bar Buildings and Pump areas.	1,000 m²
Bulk Fuel Station	2,700 m ²

Setback of Buildings and Structures

- 7.6.2 Petroleum Tank Management Association of Alberta (PTMAA) is the designated approval authority for administration of Alberta Fire Code for the Town of Whitecourt as it relates to petroleum and/or bulk fuel product storage system construction, registration, upgrading, testing, closure, maintenance and operation standards.
- 7.6.3 Prior to submitting a development permit application for gas bars and bulk fuel storage stations, the applicant shall be required to seek a permit from PTMAA by submitting a completed application form and related information. The applicant will be required to submit the approved permit from PTMAA as part of their development permit application.
- 7.6.4 The setback requirements for the above-ground and underground storage tanks from buildings and property lines shall be to the satisfaction of PTMAA.
- 7.6.5 Yard setbacks shall apply to all above ground structures, including canopies.

Site and Building Requirements

7.6.6 All parts of the site to which vehicles may have access shall be hard-surfaced if the property is accessed from a paved public road or lane, and drained to the satisfaction of the Development Authority.

7.7 HOME OCCUPATIONS

- 7.7.1 Home occupations that improve or do not affect the residential aspects of a community may be allowed. The following regulations and any additional requirements set by the Municipal Planning Commission shall establish the limits of nuisance, which a home occupation may impose on a neighbourhood:
 - a) Hazardous materials used in the home occupation shall be used, labeled, stored and disposed of in accordance with the Workplace Hazardous Materials Information System program. The Whitecourt Fire Chief or his agent may review the storage of hazardous materials and ensure community safety is maintained. Any area used for a home occupation shall be equipped with a smoke detector and a fire extinguisher as may be required by the Whitecourt Fire Department. Smoke, fumes, flames or intense light resulting from the home occupation shall not be detectable from beyond the property boundary;
 - Any solid waste of a non-residential or household nature shall be removed to the Waste Transfer Station or site as designated by the Town. Liquid wastes generated by a home occupation shall be disposed of in a manner approved by the Town of Whitecourt;
 - c) The site of a home occupation may be identified by a non-illuminated sign attached to the principal building with a maximum area of 0.3m²;
 - d) A home occupation may occupy up to 20% of a residence, and 25m² of any accessory building, not including the storage of one vehicle. All activities and storage relating to the home occupation shall take place within buildings on the site, and out of view of abutting properties. Buildings, renovations, or installations shall conform to standards required of commercial properties, including engineering certification where required. Relaxations of Bylaw standards to accommodate home occupations will not be considered; and
 - e) Sound levels resulting from a home occupation shall be in accordance with the limits set by provincial or municipal regulations.
- 7.7.2 A home occupation may generate a maximum of four vehicle movements per hour, to a maximum of sixteen (16) per day, and a maximum of eighty (80) per week. The home occupation traffic may use the laneway, if available, for up to 25% of vehicle movements.
- 7.7.3 Any storage of materials or goods related to the operation of the home based business must be located within the principal dwelling and/or accessory building(s). No outdoor storage is permitted.
- 7.7.4 A home occupation shall be operated by the permanent resident(s) of the principal dwelling, and no more than one (1) non-resident on-site employee.
- 7.7.5 Up to one (1) commercial vehicle used in association with a home occupation may be parked or stored on site. Such vehicle shall not contain hazardous materials or conflict with the Traffic Bylaw.

7.8 HOME OFFICES

7.8.1 A home office shall be an accessory use of a residence, and not occupy more than 20% of the residence.

- 7.8.2 A home office may employ any or all residents of the home. No on-site employees are permitted under this use class.
- 7.8.3 A home office shall not involve the presence of clients or customers at the residence.
- 7.8.4 A home office shall be for the purpose of office activities on the site, or administration of off-site work activities.
- 7.8.5 Outdoor storage or display of goods associated with a home office shall not be allowed on the property.

7.9 MULTIPLE FAMILY DWELLING DEVELOPMENTS

- 7.9.1 At the discretion of the Development Authority, the applicant for a multiple family dwelling or development shall provide with the application for development, site plans, design plans and working drawings including elevations which have been endorsed by a registered architect or professional engineer. The site plans shall indicate:
 - a) Location and position of all buildings and structures on the site;
 - b) Location and design of signage on the site, including any for rent signs;
 - c) Location and number of parking spaces, access and egress onto the site from public thoroughfares;
 - d) Location of an access to refuse storage areas;
 - e) Location and design of fencing on the site; and
 - f) Detailed landscaping plans for the site.
- 7.9.2 An minimum area of 20m² or 10% of the site, whichever is greater, shall be provided as common outdoor amenity area for recreational purposes, and recreational equipment may be provided on this area to the satisfaction of the Development Authority.
- 7.9.3 In the case of buildings abutting to each other and the relationship of those buildings to each other and their relationship to the land on which they are constructed, the following separation distances relating to multiple family developments shall apply:
 - a) Principal Living Room Windows shall have a minimum separation distance of 8.0m except where the window faces a street, walkway or on-site parking or circulation area in which case 7.0m may be permitted;
 - b) Habitable Room Windows shall have a minimum separation distance of 5.0m; and

c) Non-Habitable Room Windows shall have a minimum separation distance of 2.0m No separation distance is required where a non-habitable room window faces a street, walkway or on-site parking or circulation space.

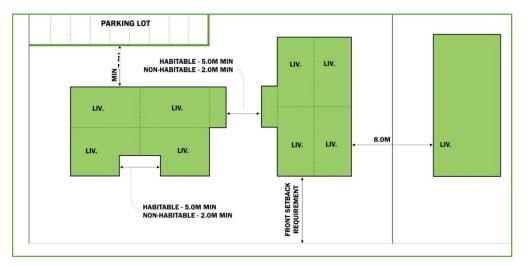


Figure 7.9.1 Separation Distances for Multi Family Dwellings

- 7.9.4 Separation distances for windows as required in Section 7.9.2, shall be effective for the full length of the exterior wall of the room in which the window is located.
- 7.9.5 The minimum separation distance regulations shall be applied where it is greater than the relevant setback requirement established for the appropriate land use district.
- 7.9.6 Notwithstanding the regulations of this Section, the Development Authority may reduce the required separation space where special aspects of design ensure equivalent or better light, ventilation, privacy or visibility from dwellings.

Design Requirements

- 7.9.7 The design of multiple family developments shall require consideration of the exterior treatment of colors, materials, and textures, as well as, setback orientations, massing, floor plans, roof lines, and wall openings.
- 7.9.8 The site design shall ensure a satisfactory relationship of buildings to circulation patterns and surrounding developments, and to well oriented, landscaped amenity areas.
- 7.9.9 Such items as mentioned in Sections 7.9.6, 7.9.7 and 7.9.8, will be at the discretion of the Development Authority.

7.10 SECONDARY SUITES

- 7.10.1 A secondary suite may be developed only in those Land Use Districts where it is listed as a use.
- 7.10.2 In residential districts, secondary suites shall only be allowed in single detached or duplex dwellings.
- 7.10.3 Only one (1) secondary suite shall be allowed per principal building.
- 7.10.4 A secondary suite shall not be allowed in an accessory building.

- 7.10.5 A secondary suite shall not exceed 40% of the total floor area of the principal building, including upper floors and basement combined, or 90m², whichever is less, and shall not be smaller than 38m².
- 7.10.6 A separate entrance door shall be required for a secondary suite, but shall not be located on any front building elevation facing a public road. Notwithstanding this requirement, however, a single entry door providing access to an enclosed, shared entry area may be provided.
- 7.10.7 A minimum of one (1) off-street parking stall shall be provided per secondary suite for the exclusive use of the occupant of the secondary suite, in addition to any other parking stalls required to serve the principal building.
- 7.10.8 A principal building containing a detached dwelling with a secondary suite may not be converted into condominiums. Ownership of a property containing a secondary suite must be an undivided fee simple.

7.11 SECURITY SUITES

- 7.11.1 All site requirements of the Land Use District in which the suite will be located shall apply to the security suite.
- 7.11.2 A security suite shall not exceed 73.0m² of living space in floor area, with the total area of the security suite not to exceed 102.0m².
- 7.11.3 Buildings shall be of permanent construction, or a portable unit attached to a permanent foundation.
- 7.11.4 A security suite may include facilities for eating, sleeping, office, or similar uses.
- 7.11.5 Security suites are accessory to the principal use of the property, and not intended for primary residential occupancy. Services will not be provided by the Town to support any residential use.
- 7.11.6 In the event that the principal use of the property changes or ceases, permission to have a security suite is revoked.

7.12 PRIVATE SWIMMING POOLS AND HOT TUBS

- 7.12.1 Private outdoor above- and below-ground swimming pools and hot tubs shall conform with the following requirements, as outlined in Figure 7.12.1:
 - a) Pools and hot tubs shall not be allowed on properties located within 20.0m from the top or bottom of the escarpment bank, as defined by the critical slope contours in the Whitecourt Municipal Development Plan-Constraints Map, or from any steep slope where the grade exceeds 15%;
 - b) The entire area of the pool or hot tub shall be protected by a fence, building, wall, or enclosure that can prevent access by unauthorized persons, and the height of the fence above the outside ground level shall be not less than 1.8m;
 - c) Openings for access through the fence or enclosure around a pool or hot tub shall be protected by a gate that is:
 - i) The same height as the fence or enclosure;
 - ii) Equipped with a self-closing device; and

- iii) Equipped with a self-latching device on the inside of the gate located not less than 1.5m above the ground level;
- d) The area around an above-ground pool or hot tub shall be sloped to drain either to a lane or road and away from adjacent properties. Permission from the Town shall be obtained prior to draining pools or hot tubs into any sewer; and
- e) Shall not be located within any required front yard.

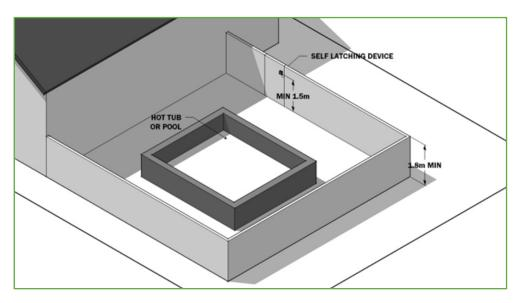


Figure 7.12.1 Private Pool and Hot Tub Requirements

8 PARKING REGULATIONS

8.1 ESTABLISHMENT OF PARKING AND LOADING STANDARDS

8.1.1 Parking, loading, curb cuts, and road access provisions shall be set forth in Part 8 this Bylaw.

8.2 OFF-STREET PARKING AND DEVELOPMENT REGULATIONS

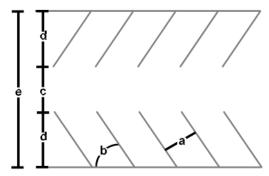
- 8.2.1 Parking stalls and loading spaces shall be clearly marked in the parking facility. Such marking shall be regularly maintained to ensure legibility to users and shall be to the satisfaction of the Development Authority.
- 8.2.2 All off-street parking facilities shall be separated from streets by a curbed soft landscaped area of at least 1.0m in width.
- 8.2.3 All off-street parking facilities shall be so constructed that:
 - a) Necessary curb cuts are located and flared to the satisfaction of the Development Authority;
 - b) Every off-street parking space provided, and the access thereto shall be hard-surfaced if the access is from a street or lane which is hard-surfaced. In industrial lots, this requirement for hard-surfacing may be waived, at the discretion of the Development Authority, for parking and access areas behind the building if one or all of the following are provided:
 - i) Additional landscaping in front of the building; or
 - ii) Façade improvements for the front of the building;
 - c) Parking facilities used at night shall have adequate lighting for the entire parking facility with such lighting being directed away from abutting residential properties and other properties where, in the opinion of the Development Authority, such lighting would have adverse effects;
 - d) Grades and drainage shall dispose of surface water, and in no case shall grades be established that would permit surface drainage to cross any sidewalk or site boundary without the approval of the Development Authority;
 - e) Parking for the physically handicapped shall also be provided as Provincial regulations require and shall be considered as part of the number of stalls required for the project;
 - f) A maximum of 5% of the total number of stalls required may be required to be provided for the handicapped by the Development Authority, provided that a maximum of three stalls may be required for any project, unless exceptional circumstances due to the magnitude of development would warrant more than three stalls;
 - g) Commercial, industrial, multi-family residential, or institutional driveways and parking areas that are connected to a paved roadway must be paved or otherwise hard surfaced within one (1) year of building completion or occupancy, whichever occurs first; and
 - h) Residential driveways connecting to a street shall be paved or otherwise hard surfaced within one (1) year of building completion or occupancy, whichever occurs first .

8.3 MINIMUM PARKING FACILITY DIMENSIONS

8.3.1 The minimum dimensions of manoeuvering aisles and parking stalls shall be in accordance with Table 8.3.1.

Stall Width (a)	Parking Angle (b)	Aisle Width (c)		Stall Depth Perpendicular to Aisle (d)	Parking Unit Depth (e)	
		One-Way	Two-Way		One-Way	Two-Way
7.0m	0°	3.4m	7.0m	3.0m	9.4m	13.0m
3.0m	30°	3.1m	7.0m	5.4m	13.9m	17.8m
3.0m	45°	3.6m	7.0m	6.1m	15.8m	19.2 m
3.0m	60°	6.0m	7.0m	6.4m	18.8m	19.8m
3.0m	90°	7.0m	7.0m	6.0m	19.0m	19.0m





- 8.3.2 Up to 15% of the number of parking stalls required in Section 8.4 may be reduced in stall width and depth, at the discretion of the Development Authority, provided that:
 - a) The stall width and depth are reduced by no more than 10% of the size required in Table 8.3.1; and
 - b) The parking stalls with reduced stall width and depth are clearly marked for small car parking.

8.4 NUMBER OF OFF-STREET PARKING STALLS REQUIRED

- 8.4.1 Where a building is enlarged, or altered, or a change in the use occurs in such a manner as to cause a more intensive use of that building, provisions shall be made for the additional parking spaces required under the Bylaw. The calculations shall be based on the number of additional parking spaces required as a result of the enlargement, alteration or change in the use of the building, in addition to parking spaces that may have been removed due to the enlargement or alteration.
- 8.4.2 The minimum number of off-street parking stalls required for each use of building or development shall be as specified in Table 8.4.1

Table 8.4.1 Number of Required Off-Street Parking Stalls by Use

Use	Regulation
Single Detached and Duplex Dwellings	2 per dwelling unit
Multiple Family Dwellings of one bedroom or less per dwelling unit	1.7 per dwelling unit
Multiple Family Dwellings of two or more bedrooms per dwelling unit	2 per dwelling unit
Manufactured Home Park	2 per dwelling unit

Commercial

Use	Regulation
Business	1 for every $50m^2$ of gross leasable area
Retail and Service Shop	1 for every $50m^2$ of gross leasable area
Eating and Drinking Establishment	1 for every 6 seats, minimum of 3 stalls
Drive-through Restaurant	1 for every 50m ² of gross leasable area
Automotive Vehicle Repair and Service Automotive Vehicle Sales and Rental	1 for every 50m ² of gross leasable area
Hotels Motels	1 per sleeping unit and 1 per 3 employees on maximum shift

Industrial

Use	Regulation
Light manufacturing plants; warehouse space;	1 space for every 70m ² of gross floor area
wholesale and storage buildings and yards; servicing	or one space per employee on maximum
and repair establishments; research laboratories;	shift plus a number of visitor parking
and public utility buildings. Medium to heavy	spaces as specified by the Development
manufacturing plants, mills or shops.	Authority.

The industrial regulations may be varied at the discretion of the Development Authority to accommodate up to one employee on a maximum shift where it is anticipated the workers would be employed in yards or outdoor areas.

Places of Assembly

Use	Regulation
Auditoriums, churches, halls, theatres and other amusement or recreational places	1 per 10 seating spaces or 1 per 10m ² used by the patrons, whichever is deemed to be the most applicable standard given the nature of the application as determined by the Development Authority

Day Care Facilities

Use	Regulation
Day Care Facilities	1 per 50m ² of gross floor area

Schools

Use	Regulation	
Elementary and Junior High Schools	1 per employee	
	0.1 per student	
High Schools	1 per employee	
	0.25 per student	
Post-secondary or adult education facilities including	1 per employee	
universities, educational consortiums and other college-type facilities or commercial schools	0.5 per student	

Hospitals and Similar Uses

Use	Regulation
Hospitals	2 per bed
Assisted Living Facilities	1 per bed

- 8.4.3 Where, in the opinion of the Development Authority, parking facilities have previously been provided to specifically serve a proposed project, the number of parking stalls required on a site pursuant to Section 8.4.2 may be reduced accordingly.
- 8.4.4 The number of parking stalls required may be reduced where, in the opinion of the Development Authority, the parking required by various users on a site will vary according to time so that all needs as defined in this Bylaw can be met at any given time by the reduced number of stalls.
- 8.4.5 In the case of a use not specified in Section 8.4.2, the number of stalls provided shall be the same as for a similar use as determined by the Development Authority.
- 8.4.6 Where a development on a parcel falls within more than one use of a building or development, the required number of spaces shall be the sum of the requirements for each of the uses as specified under Section 8.4.2.
- 8.4.7 Where there are a fractional number of parking spaces required by this Bylaw, the next highest number of stalls shall be provided.
- 8.4.8 The design of the parking area can be altered where the Development Authority considers that the situation warrants variance of the standard design.
- 8.4.9 For multiple family developments, one (1) guest parking stall shall be provided per seven (7) dwellings for guest parking purposes. Visitor parking stalls should be clearly visible from the entrance to the development, and should be clearly marked as 'Guest Parking'.

- 8.4.10 Elementary and Junior High School developments shall provide:
 - a) A minimum of one (1) queuing space per fifty (50) students;
 - b) The minimum number of parking stalls as required in Table 8.4.1 for any planned future development of the school site; and
 - c) Additional off-street parking stalls or queuing spaces, at the discretion of the Development Authority.

8.5 SHARED PARKING FACILITIES

- 8.5.1 Parking may be supplied at a site other than the site of the principal use provided that it is in accordance with the following regulations:
 - a) On other than residential property and subject to the approval of the Development Authority, an owner of land or a group of such owners may pool required off-street parking stalls within one or more shared parking facilities and may thereby collectively fulfill the requirements of Section 8.4;
 - b) Where a group of uses is served by a shared parking facility, the requirement for such facility shall be the sum of the off-street parking requirements for each of the uses served by the parking facility;
 - c) Where a group of uses or businesses pool their parking requirements onto one lot, such a shared lot shall be located no more than 120m from the site of any benefiting use; and
 - d) Deleted 2021, Bylaw 1506-9.
- 8.5.2 Site coverage and drainage control options for shared parking facilities shall be calculated subject to the direction and discretion of the Development Authority.
- 8.5.3 The Town will register a development agreement in relation to shared parking facilities which will ensure that the agreed number of parking stalls shall be secured for public use.

8.6 **OFF-STREET LOADING**

- 8.6.1 Where a proposed development will, from time to time, require pick-up or delivery of people or materials, adequate space for loading and unloading shall be provided and maintained on the site to the satisfaction of the Development Authority.
- 8.6.2 Pursuant to Section 8.6.1, the Development Authority shall consider the following criteria when reviewing off-street loading requirements:
 - a) Off-street loading spaces shall have dimensions of not less than 4.0m in width and 8.0m in length;
 - b) Have overhead clearance of not less than 5.3m above grade;
 - c) Have vehicular access to and exit from a street or lane either directly or by a clearly defined traffic aisle;
 - d) Be sited at an elevation or elevations convenient to a major floor level in the building or to a utility elevator serving each major floor level;

- e) Be so graded and drained as to dispose of all surface water. In no case shall grades be established that would permit drainage to cross site boundaries or sidewalks without the approval of the Development Authority;
- f) Be paved or hard-surfaced where an off-street parking facility is required to be paved or hardsurfaced;
- g) Have adequate lighting to the satisfaction of the Development Authority; and
- Be screened on each side abutting or fronting on any property in a residential District by a wall, fence, earth berm or hedge of not less than 2.0m in height, to the satisfaction of the Development Authority.

8.7 VEHICLE ORIENTED USES

- 8.7.1 Vehicle oriented uses shall include drive-through food services, gas bars, service stations, drive-through vehicular services and other developments providing drive-through services in which patrons generally remain inside their vehicles.
- 8.7.2 Vehicle oriented uses shall be located only where the Development Authority is satisfied that the development will not adversely affect the functioning of surrounding public roadways.
- 8.7.3 The minimum site width shall be 25.0m.
- 8.7.4 Queuing space shall be provided as follows:
 - a) For drive-through food services, and other development having a service window, a minimum of four (4) inbound queuing spaces shall be provided for each service window; or
 - b) For drive-through vehicle services, a minimum of one (1) inbound queuing spaces shall be provided for each service bay;
 - c) A minimum of one (1) outbound queuing space shall be provided prior to exiting into any public roadway;
 - d) Each queuing space shall be a minimum of 6.5m long and 3.0m wide. Queuing lanes shall provide sufficient space for turning and maneuvering.

8.8 **BICYCLE PARKING**

8.8.1 Unless otherwise allowed by the Development Authority, the required number of bicycle parking stalls for a use shall be as set forth in Table 8.8.1.

Table 8.8.1 Bicycle Parking Standards

Use	Number of Bicycle Parking Spaces
Residential Uses with 10 or more dwelling units and all non-residential uses except education uses	5% of car parking requirement but in no case less than 4 stalls
All Commercial Uses	10% of car parking requirement but in no case less than 2 stalls
All Educational Uses	10% of students based on projected design capacity

8.8.2 In lieu of bicycle stalls, bicycle racks may be provided.

Design and Location of Bicycle Parking:

- 8.8.3 Each bicycle parking stall shall be a minimum of 0.6m in width and 1.8m in length, with a minimum overhead clearance of at least 2.1m.
- 8.8.4 Bicycle parking shall be designed so that bicycles may be securely locked to the rack, railing or other similar device without undue inconvenience and will be reasonably safeguarded from intentional or accidental damage.
- 8.8.5 Adequate access to and exit from individual bicycle parking stalls shall be provided to the satisfaction of the Development Authority, with an aisle of not less than 1.5m in width to be provided and maintained beside or between each row of bicycle parking.
- 8.8.6 Bicycle parking shall be separated from vehicle parking by a physical barrier or a minimum 1.5m of open space.
- 8.8.7 Required bicycle parking stalls shall be wholly provided on the same site as the building.
- 8.8.8 Bicycle parking stalls shall be visibly located where possible and provided in one or more of the following ways, to the satisfaction of the Development Authority:
 - a) Secure bicycle storage rooms, lockers, racks or railings or other such device inside the building;
 - b) Secure bicycle storage rooms, lockers, racks or railings or other similar device in any accessory parking area; and,
 - c) Within a required or non-required yard or building setback of a site but not more than 15.2m from a principal entrance of the building.

8.9 CURB CUTS

- 8.9.1 In Low Density Residential Districts:
 - a) For corner lots, the nearest edge of a proposed curb cut to the nearest curb-line of the street intersection shall not be less than 12.0m.
 - b) One driveway up to 6.0m in width or a shared driveway up to 12.0m in width, may be developed between any front property line and the roadway; or
 - c) One driveway with a maximum width of 7.25m or a shared driveway up to 14.5m in width may be developed between a front property line and the roadway if an uninterrupted distance of 7.0m is available on the roadway abutting the property for on-street parking.
- 8.9.2 In Multiple Family Residential, Commercial and Industrial Districts:
 - a) The nearest edge of a proposed curb cut to the nearest curb-line of the street intersection shall not be less than 50m from any arterial or major collector, and shall not be less than 20m from any other public road; and
 - b) The maximum width at the curb cut shall not exceed 13.0m at curb line and 9.0m at property line.
- 8.9.3 No part of a driveway shall be closer than 7.0m from the intersection of a lane with a roadway.
- 8.9.4 The Development Authority may, at their discretion, require the use of shared approaches.

8.10 LIMITED ACCESS TO ROADS

- 8.10.1 No access for vehicles will be permitted from an arterial road as designated by a Statutory Plan to any residential site, unless the access serves three or more dwelling units.
- 8.10.2 No vehicle access to a public road will be allowed from any commercial, industrial, institutional, or multifamily residential site, unless turning space is provided on the site such that vehicles entering upon the site may turn before re-entering the street.
- 8.10.3 Access to highways shall be limited to arterial roads, collector and service roads, and where no service roads are provided access shall be limited to those access points approved by Alberta Transportation.

9 SIGN PROVISIONS

9.1 ESTABLISHMENT OF SIGN PROVISIONS

9.1.1 Sign provisions shall be set forth in Part 9 of this Bylaw.

9.2 **DEFINITIONS**

9.2.1 In addition to the definitions contained in Section 1.8 of this Bylaw, the following definitions apply:

"A-BOARD SIGN" means a self-supporting temporary sign comprised of two panels, which are joined at the top and stand independently of a building.

"BANNER SIGN" means a temporary sign of lightweight, non-rigid fabric or material mounted to a pole, fence, structure or building.

"BILLBOARD SIGN" means an off-site sign supported by one or more uprights, braces or pylons, which stands independently of a building.

"CANOPY SIGN" means a canopy or awning which projects from a structure or building and displays the building or proprietor's identification.

"DIGITAL DISPLAY" means a sign display that uses electronic technologies, such as LCD, LED or projection.

"ENTRANCE FEATURE SIGN" means a sign that displays the name of a community, neighbourhood, or development, which may include a related logo or graphic, and is permanently placed at the entrance to the area.

"FASCIA SIGN" means a sign attached to or marked on and parallel to the face of a building or permitted structure. A Fascia sign does not include a Projecting or Canopy sign.

"FREESTANDING SIGN" means a sign supported by one or more uprights, braces or pylons and which stands independently of a building.

"INFLATABLE SIGN" means a temporary sign comprised of an inflated three-dimensional object, which is anchored or affixed to a building or site.

"OFF-SITE SIGN" means a sign that advertises goods, products, services or facilities, or directs persons to a different site from where the sign is located. An off-site sign is not located on the site of the goods, products, services or facilities advertised.

"ON-SITE SIGN" means a sign that advertises goods, products, services or facilities that are located on the same site as the sign.

"PORTABLE SIGN" means a temporary sign, which may be illuminated, that is mounted on a trailer, stand or similar support structure designed to be readily relocated.

"PORTABLE SIGN, OFF-SITE" means an off-site temporary sign, which may be illuminated, that is mounted on a trailer, stand or similar support structure designed to be readily relocated.

"PROJECTING SIGN" means a sign other than a canopy or awning sign which projects from a structure or a building face or wall. A Projecting sign does not include a sign attached to the ground. "ROOF SIGN" means any sign erected upon, against or directly above a roof or on top of or above the parapet wall of a building.

"SIGN" means an object or device intended for the purpose of advertising or calling attention to any person, matter, or event.

"SIGN AREA" means the total surface area within the outer periphery of a sign, and, in the case of a sign comprised of individual letters or symbols, shall be calculated as the area of a rectangle enclosing the letters or symbols. Frames and structural members not bearing advertising matter shall not be included in computation of surface area.

"SIGN ILLUMINATION" means the lighting of a sign by an internal or external source of artificial light.

"TEMPORARY SIGN" means a sign that is portable or removable from a site and used for advertising of a limited duration.

9.3 SIGNS EXEMPT FROM REQUIRING A DEVELOPMENT PERMIT

- 9.3.1 Except as stated in Section 9.3.2, no person shall erect or exhibit a sign unless a development permit has been granted for the sign.
- 9.3.2 A permit is not required for the following signs:
 - a) Signs posted or exhibited by or on behalf of the federal, provincial or municipal government;
 - b) Campaign signs for federal, provincial, municipal, or school board elections on private properties for no more than thirty (30) days, or such other time as regulated under provincial or federal legislation, provided that:
 - i) The consent of the property owner or occupant is obtained;
 - ii) Such signs do not obstruct traffic sight lines;
 - iii) Such signs are not attached to utility poles;
 - iv) Such signs indicate the name and address of the sponsor and the person responsible for removal; and
 - v) Such signs are removed within ten (10) days of the election date;
 - c) Traffic and directional signs authorized by the Town of Whitecourt or provincial authorities;
 - d) Signs posted or exhibited as a requirement of an application for rezoning, subdivision agreement, or other similar application, provided that such signs are removed after all relevant appeal periods have elapsed.
 - e) Signs posted or exhibited in or on an operating motor vehicle if the vehicle is not temporarily or permanently parked solely for the purpose of displaying the sign;
 - f) Signs posted or exhibited in a building, including inside a window;

- g) Signs posted or exhibited solely for the identification of the land or building, or the occupants within the land or building, on which the signs are displayed, provided that:
 - i) Each sign does not exceed 1.0m² in area; and
 - ii) A maximum of one (1) sign for each occupant is posted at each entrance from which access to a public roadway is provided;
- h) The erection of an on-site sign offering any single detached dwelling or single detached dwelling site for development, for sale, for lease or for rent providing the sign does not exceed 0.6m² in size;
- The erection of an on-site sign offering a multiple dwelling site, a commercial site, an industrial site for development, for sale, for lease or for rent providing the sign does not exceed 1.5m² in size;
- j) The erection of an on-site sign for the construction or demolition of a building, provided that:
 - i) Each sign does not exceed 4.0m² in area;
 - ii) Each sign is not capable of being illuminated;
 - iii) A maximum of one (1) sign is posted on each side of the building or land facing a different public roadway; and
 - iv) Such signs are removed within ten (10) days of the referenced activity;
- k) A-Board signs, provided they comply with Section 9.6;
- I) On-site temporary signs that do not exceed 0.2m²; and
- m) Off-site temporary signs for the advertisement of a community event, provided that:
 - i) Each sign does not exceed 1.0m² in area;
 - ii) Such signs do not obstruct traffic sight lines; and
 - iii) Such signs are removed within ten (10) days of the advertised event.

9.4 DEVELOPMENT PERMIT APPLICATION FOR A SIGN

- 9.4.1 In addition to the development permit application requirements specified under Section 3.5 of this Bylaw, a development permit application for a sign shall include:
 - a) Written consent from the registered owner of the site on which the sign is to be located;
 - b) Site plan showing proposed sign location and dimensions from the sign to:
 - i) Property lines;
 - ii) Adjacent buildings and signs;
 - iii) Nearest intersection; and
 - iv) Any sidewalks and curbs;

- c) Sign drawing showing:
 - i) Sign dimensions including sign area, clearance from grade and any projections;
 - ii) Design details and material specifications; and
 - iii) Method of supporting or attaching the sign;
- d) At least two different photographs showing the proposed sign location, including any adjacent buildings and signs; and
- e) At the request of the Development Authority, an engineer-approved plan to ensure the safety of the sign design and placement.

9.5 GENERAL SIGN REGULATIONS

- 9.5.1 All signs shall be erected and maintained so that they are not unsightly, or in such a state of disrepair as to constitute a hazard.
- 9.5.2 No person shall erect or place a sign, so that it would be considered, in the opinion of the Development Authority, to be a traffic hazard, or obstruct the vision of vehicular traffic.
- 9.5.3 Signs with flashing lights shall not be permitted in any District.
- 9.5.4 All applications for signs abutting a highway right-of-way shall be referred to Alberta Transportation to ensure that provincial requirements and regulations are respected in the approval process.
- 9.5.5 Quality, aesthetic character and finishing of sign construction shall be to the satisfaction of the Development Authority.
- 9.5.6 The area around sign structures shall be kept clean and free of overgrown vegetation, and free from refuse material.

Where, in the opinion of the Development Authority, a proposed sign in a Commercial or Industrial District might be objectionable to a resident in any abutting Residential District, the Development Authority may impose such other regulations as he feels would protect the interests of residents.

- 9.5.7 Except as otherwise provided in this Bylaw:
 - a) A sign, or part of a sign, shall not be placed on or project over Town property or right-of ways, unless written approval has been granted by the Town;
 - b) Only on-site signs shall be permitted; and
 - c) The maximum area of any sign shall be 35.0m².
- 9.5.8 Any poles or other structural features used for the support or fixing of signage that may be visible along the highway corridor or downtown streets should be black in colour and comply with the Whitecourt Vitalization Plan.
- 9.5.9 In the event of conflicts or unforeseen problems, Whitecourt reserves the right to request the removal of offending signs and issue a violation tag.

9.6 A-BOARD SIGNS

- 9.6.1 One (1) A-Board sign is allowed for a business.
- 9.6.2 Maximum width is 0.6m and maximum height is 1.0m.
- 9.6.3 An A-Board sign shall be placed:
 - a) Directly in front of the business to which it refers;
 - b) If on a sidewalk, on the outside of the sidewalk in line with meters and light poles; and
 - c) To allow at least 1.8m of sidewalk width for pedestrian traffic.
- 9.6.4 An A-Board sign shall only be allowed on sidewalks during hours when the business is open to the public.
- 9.6.5 An A-Board sign must be constructed of weatherproof materials.

9.7 BANNER SIGNS

9.7.1 Subject to Section 9.5.7(a), a Banner sign that is proposed to cross a public roadway must be at least 6.5m above the public roadway.

9.8 BILLBOARD SIGNS

- 9.8.1 A Billboard sign shall only be located on a lot abutting a highway except where otherwise permitted in this bylaw.
- 9.8.2 Maximum sign area of all sign faces is 40.0m².
- 9.8.3 Maximum height is 5.5m above the grade of the highway or 10.0m above the grade of the site of the sign, whichever is lowest.
- 9.8.4 Where a Billboard sign is attached to a building it shall not project above the building to which it is attached.
- 9.8.5 A Billboard sign must be at least 100.0m from another Billboard sign.
- 9.8.6 A Billboard sign must be at least:
 - a) 5.0m from a property line;
 - b) 30.0m from the intersection of any roadway with another public roadway; and
 - c) 200.0m from the edge of the pavement of a highway.
- 9.8.7 Notwithstanding Section 9.5.7(a), the Town may authorize a Billboard sign that exclusively advertises for community needs to be located within a public right-of-way.

- 9.8.8 The design, character, location and construction of a billboard sign shall be to the satisfaction of the Development Authority, who shall take into consideration the following aspects:
 - a) Compatibility with the general architectural lines and forms of nearby buildings and the character of the streetscape or area within which it is to be located;
 - b) The restriction of natural light to the surrounding buildings; and
 - c) Its position so that it does not severely obstruct the horizon line when it is viewed from vehicular traffic traveling past it from any direction.

9.9 CANOPY SIGNS

- 9.9.1 Minimum clearance is 2.4m between the bottom of the Canopy and the sidewalk, walkway or ground level.
- 9.9.2 In Commercial Districts where the front portion of the building extends out to the front property line, a Canopy sign may project up to 2.0m over the sidewalk.

9.10 DIGITAL DISPLAYS

- 9.10.1 A digital display may be part of a Fascia, Freestanding, Portable or Roof sign and shall comply with the regulations for such signs.
- 9.10.2 All digital displays shall be equipped with ambient light monitors that automatically adjust the brightness of sign illumination based on ambient light conditions.
- 9.10.3 Static images must have a display duration of at least 6 seconds.
- 9.10.4 Animated images may be allowed at the discretion of the Development Authority and shall not interfere with or obstruct a motor vehicle driver's vision or interpretation of oncoming traffic signs or traffic signal lights.

9.11 ENTRANCE FEATURE SIGNS

- 9.11.1 In a Residential District, one (1) Entrance Feature sign each may be allowed for an apartment, multifamily complex, manufactured home park or a subdivision provided that the sign is:
 - a) 4.0m² or less in area;
 - b) 2.0m or less in height; and
 - c) 0.6m or more from a property line.
- 9.11.2 In a Non-Residential District, one (1) Entrance Feature sign each may be allowed for a community, neighbourhood, or subdivision provided that the sign blends in with the architecture or development theme of the surrounding area, to the satisfaction of the Development Authority.
- 9.11.3 An Entrance Feature sign shall not contain an advertisement in any form.

9.12 FASCIA SIGNS

- 9.12.1 In a Commercial or Industrial District, one (1) Fascia sign may be allowed for each occupant within a development provided that the sign is:
 - a) 2.0m or less in height;
 - b) Projecting no more than 0.3m from the face of the structure or building;
 - c) Not greater than the length of the bay that the sign identifies; and
 - d) 30% or less of the building face or bay that the sign identifies.
- 9.12.2 In a Residential District, one (1) Fascia sign may be allowed for an approved home occupation provided the sign area is 0.3m² or less.
- 9.12.3 Occupants of a double fronting development may be allowed one (1) additional Fascia sign for the second fronting building face.
- 9.12.4 Fascia signs may not be permitted on the building face above third storey offices and bays.
- 9.12.5 Notwithstanding Section 9.12.1(d), a Fascia sign mural, which is painted onto the wall, may encompass up to 100% of the wall to which it is painted, subject to Section 9.5.5.

9.13 FREESTANDING SIGNS

- 9.13.1 Maximum sign area of all sign faces is 30.0m² for the first 90.0m of frontage, with an area increase of 15m² for every additional 90.0m of frontage, or portion thereof.
- 9.13.2 Maximum height is 9.1m above grade. A Freestanding sign that is highway-oriented and within 200.0m of the edge of the pavement of the highway shall not be more than 9.1m above the grade of the highway or 15.0m above the grade of the site of the sign, whichever is lowest.
- 9.13.3 A Freestanding sign must be at least 20.0m from any other sign.
- 9.13.4 A Freestanding sign must be at least 90.0m from another Freestanding sign.
- 9.13.5 A Freestanding sign must be at least 0.6m from a property line, and at least 2.0m from overhead utility lines.
- 9.13.6 A Freestanding sign may rotate at no more than six revolutions per minute.
- 9.13.7 All Freestanding signs within the same parcel shall provide similar architectural character and design features. The height of the display area of each sign measured from the ground level shall be consistent in each parcel to the satisfaction of the Development Authority.

9.14 ILLUMINATION OF SIGNS

- 9.14.1 No illumination of signs shall be allowed in a Residential District.
- 9.14.2 Signs shall be illuminated in such a manner as to:
 - a) Avoid excessive illumination of adjacent properties;
 - b) Not project onto any residential property;

- c) Not exceed 0.3 footcandles above ambient light conditions during daytime; and
- d) Not exceed 300nits between sunset and sunrise.
- 9.14.3 Where, in the opinion of the Development Authority, the illumination of adjacent properties is excessive, the Development Authority may require the sign to be de-energized during certain hours as a condition of the development permit.

9.15 INFLATABLE SIGNS

- 9.15.1 An Inflatable sign must be tethered or anchored so that it is touching the ground or surface to which it is attached.
- 9.15.2 Maximum height is 9.2m.

9.16 **PORTABLE SIGNS**

- 9.16.1 Maximum sign area is 4.6m².
- 9.16.2 A Portable sign must be at least 20.0m from any other sign.
- 9.16.3 A Portable sign must be at least 0.6m from a property line.

9.17 PORTABLE SIGNS, OFF-SITE

- 9.17.1 An Off-Site Portable sign must comply with Section 9.16.
- 9.17.2 An Off-Site Portable sign must be at least 90.0m from another Off-Site Portable sign.
- 9.17.3 A maximum of one (1) Off-Site Portable sign may be allowed on a single lot.
- 9.17.4 If a lot has been approved for an Off-Site Portable sign, the Development Authority shall not consider any subsequent development permit applications for an Off-Site Portable sign for the same lot until six (6) months has elapsed from the expiration of the previously approved development permit.

9.18 **PROJECTING SIGNS**

- 9.18.1 A Projecting sign shall be attached to the structure to which it refers. No framework or other supporting devices shall be visible (i.e. guy wires, cables, etc.).
- 9.18.2 Support shall not be provided by "A" frames.
- 9.18.3 A Projecting sign does not include a Canopy sign.
- 9.18.4 Minimum clearance is 2.4m above grade.
- 9.18.5 A Projecting sign shall not project more than:
 - a) 2.5m from the face of a building;
 - b) 2.0m over a sidewalk; or

c) 2.0m above the top of a parapet.

9.19 ROOF SIGNS

- 9.19.1 No portion of a Roof sign shall overhang the roof on which it is located.
- 9.19.2 No supporting structures shall be visible to the public unless finished in an aesthetically pleasing manner to the satisfaction of the Development Authority.

9.20 TEMPORARY SIGNS

- 9.20.1 Notwithstanding Section 9.6.1, one (1) temporary sign may be allowed for every 30.0m of frontage or portion thereof with the exception of Portable Sign, Off-Site.
- 9.20.2 All development permits issued for temporary signs shall be valid within a six (6) month period as established by the Development Authority.
- 9.20.3 All temporary signs that require a development permit must display the permit in a conspicuous location on the sign for which the permit is issued.

SIGN USE CLASS	RESIDENTIAL DISTRICTS	COMMERCIAL DISTRICTS	INDUSTRIAL DISTRICTS
A-Board		PERMITTED	
Banner		DISCRETIONARY	
Billboard		PERMITTED ONLY IN C-3, C-7; PERMITTED DISCRETIONARY IN C-2	
Canopy		PERMITTED	
Entrance Feature	PERMITTED	DISCRETIONARY	PERMITTED
Fascia	PERMITTED		
Freestanding	PERMITTED, EXCEPT IN C-5; DISCRETIONARY IN C-1, C-6 PERMITTED		
Inflatable		PERMITTED, EXCEPT IN C-4, C-6	PERMITTED
Portable		PERMITTED, EXCEPT IN C-5; DISCRETIONARY IN C-6;	PERMITTED
Portable, Off-Site		PERMITTED ONLY IN C-2, C-3; DISCRETIONARY IN C-1, C-6, C-7 PERMITTED	
Projecting		PERMITTED	
Roof		PERMITTED, EXCEPT IN C-4, C-6; DISCRETIONARY IN C-1, C-5	PERMITTED

Table 9.20.1 Overview of Permitted and Discretionary Signs

10 DISTRICTS AND DISTRICT REGULATIONS

10.1 ESTABLISHMENT OF DISTRICTS AND DISTRICT REGULATIONS

10.1.1 Land Use Districts and Land Use District regulations shall be set forth in Part 10 of this Bylaw.

10.2 LAND USE DISTRICTS

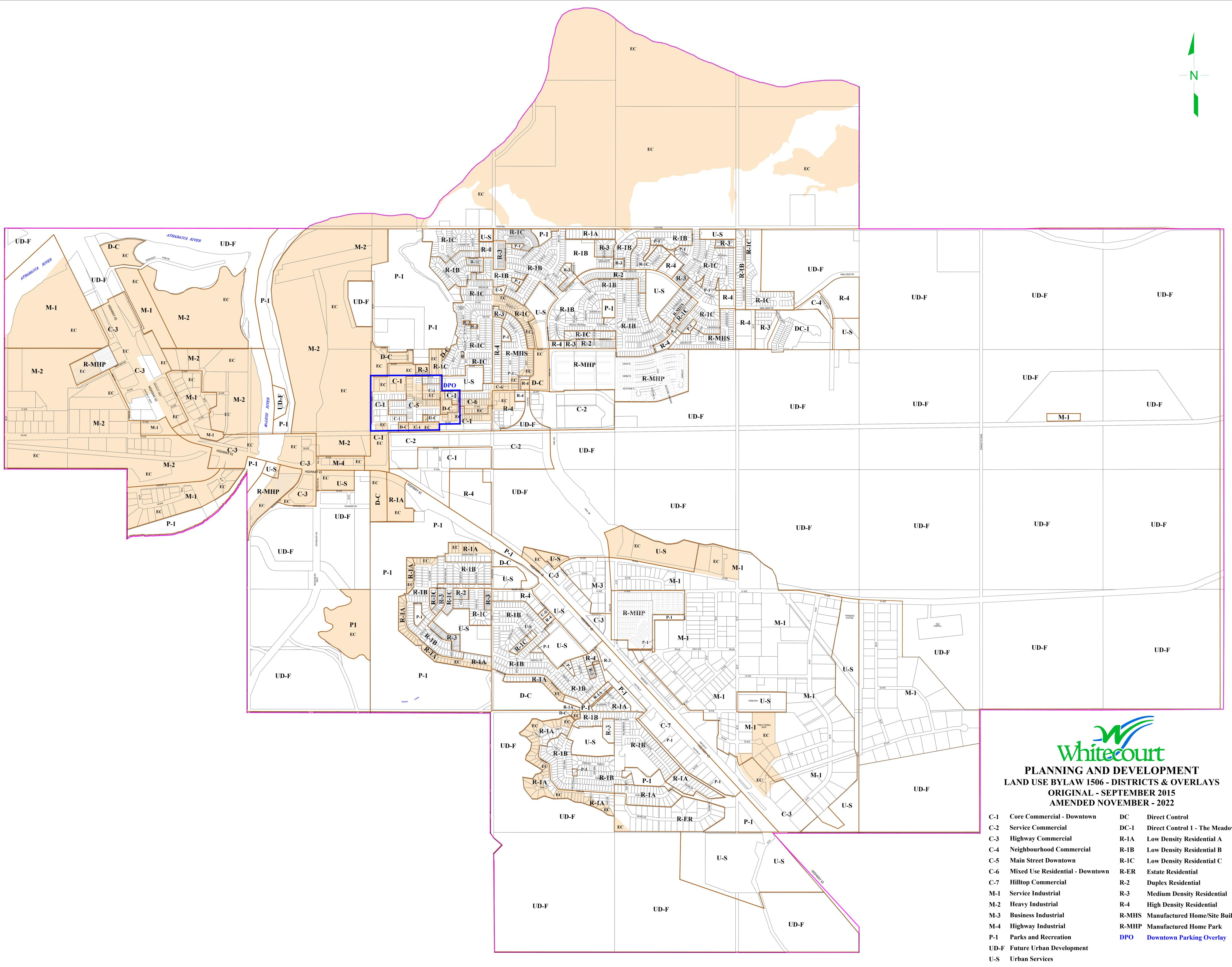
10.2.1 Whitecourt is hereby divided into the Land Use Districts set out in Table 10.2.1.

Table 10.2.1 Land Use Districts

Short Form	Full Form
R-1A	Low Density Residential A
R-1B	Low Density Residential B
R-1C	Low Density Residential C
R-ER	Estate Residential
R-2	Duplex Residential
R-3	Medium Density Residential
R-4	High Density Residential
R-MHS	Manufactured Home/Site Built
R-MHP	Manufactured Home Park
C-1	Core Commercial - Downtown
C-2	Service Commercial
C-3	Highway Commercial
C-4	Neighbourhood Commercial
C-5	Main Street - Downtown
C-6	Mixed Use Residential - Downtown
C-7	Hilltop Commercial
M-1	Service Industrial
M-2	Heavy Industrial
M-3	Business Industrial
P-1	Parks and Recreation
UD-F	Future Urban Development
U-S	Urban Services
DC	Direct Control
EC	Environmental Constraints Overlay

10.3 LAND USE DISTRICT MAP

- 10.3.1 Land Use Districts specified under Section 10.2 are described in the short form on the Land Use District Map, which is an integral part of this Bylaw.
- 10.3.2 The District boundaries are delineated on the Land Use District Map. Where uncertainty arises as to the precise location of the boundary of any District, the following rules shall apply:
 - a) Where a boundary is shown as following a street, lane, stream or canal, it shall be deemed to follow the centre-line thereof;
 - b) Where a boundary is shown as approximately following a lot line, it shall be deemed to follow the lot line; and
 - c) In circumstances not covered by a) and b) the location of the District boundary shall be determined:
 - Where dimensions are set out on the Land Use District Map, by the dimensions so set; or
 - ii) Where dimensions are not set out on the Land Use District Map with respect to such boundary, by measurement of and use of the scale shown on the Land Use District Map.
- 10.3.3 Where the application of the above rules does not determine the exact location of the boundary of a District, Council either on its motion or upon written application being made to it by any person requesting the determination of the exact location of the boundary shall fix the portion of the District boundary in doubt or dispute in a manner consistent with the provisions of this Bylaw and the degree of detail as to measurements and directions as the circumstances may require.
- 10.3.4 After Council has fixed a District boundary pursuant to the provisions of Section 10.3.3, the portion of the boundary so fixed shall not be thereafter altered except by an amendment to this Bylaw.
- 10.3.5 Council shall maintain a list of its decisions with respect to boundaries or portions thereof fixed by Council.





C-1	Core Commercial - Downtown	DC	Direct Control
C-2	Service Commercial	DC-1	Direct Control 1 - The Meadows
C-3	Highway Commercial	R-1A	Low Density Residential A
C-4	Neighbourhood Commercial	R-1B	Low Density Residential B
C-5	Main Street Downtown	R-1C	Low Density Residential C
C-6	Mixed Use Residential - Downtown	R-ER	Estate Residential
C-7	Hilltop Commercial	R-2	Duplex Residential
M-1	Service Industrial	R-3	Medium Density Residential
M-2	Heavy Industrial	R-4	High Density Residential
M-3	Business Industrial	R-MHS	Manufactured Home/Site Built
M-4	Highway Industrial	R-MHP	Manufactured Home Park
P-1	Parks and Recreation	DPO	Downtown Parking Overlay
UD-F	Future Urban Development		
U_S	Urhan Services		

EC Environmental Constraints Overlay

10.4 'R-1A' LOW DENSITY RESIDENTIAL

Purpose

10.4.1 This district is generally intended to accommodate single detached and duplex dwellings in areas where lots are larger than those normally provided in R-1B and R-1C Districts.



Uses

10.4.2 Permitted and Discretionary Uses for the R-1A District are outlined in Table 10.4.1.

Table 10.4.1 Permitted and Discretionary Uses

Permitted Uses	Discretionary Uses	
 Accessory Building Home Office Single Detached Dwelling Duplex, one unit per lot Park Private Swimming Pool Public Utility, not containing an office Entrance Feature Sign Fascia Sign 	 Accessory Use Bed & Breakfast Boarding or Lodging House Day Care Facility Family Care Facility Home Occupation Places of Worship Secondary Suite 	

10.4.3 Other uses which, in the opinion of the Municipal Planning Commission, are similar to the permitted or discretionary uses and which conform to the general purpose and intent of this district shall be considered a Discretionary Use.

Site Standards

10.4.4 In addition to the Regulations contained in Sections 6 and 7, standards which shall apply to every development in the R-1A District are outlined in Table 10.4.2.

Additional Regulations

- 10.4.5 A two-car parking area shall be provided to the rear, side or front of the dwelling and may take the form of a garage or carport. In the case of a dwelling fronting onto an arterial road, the parking area shall access from the lane where one is provided.
- 10.4.6 The following regulations shall apply to duplexes:
 - a) If an application for a duplex development is not made within five years of plan registration, or if 50% of the lots within the subdivision have been developed, the Municipal Planning Commission may consider a request to allow single detached dwelling development on any duplex site;
 - b) Design techniques including, but not limited to, the use of sloped roofs, variations in building setbacks and articulation of building façades, shall be employed to minimize the perception of repetition when viewed from adjacent residential areas and roadways; and

c) Building finishes shall be compatible with the exterior finishing materials and colours typical of adjacent single detached housing.

Table 10.4.2 Site Standards

Regulation	Standard
Site Area (Minimum):	The product of the minimum site depth and site width
Site Width (Minimum):	18.0m for lots with lane 20.0m for lots without lane
	21.0m for corner and double fronting lots
	For duplexes, site width applies to the combined width of both lots.
	For irregular and pie-shaped lots, site width shall be measured from the point of the minimum front yard setback.
Site Depth (Minimum):	34.0m
Front Yard (Minimum):	6.0m to the garage entry, or 4.0m to the dwelling unit, or 4.0m to the building where a side, angled, or curved approach is provided to an attached garage, provided adequate maneuvering space is provided on the property or a joint access agreement is provided on neighbouring property, or 7.6m for any dwelling or garage on collector roads. For corner and double fronting lots, the regulations may be varied at the discretion of the Development Authority.
Side Yard (Minimum):	1.5m for buildings of less than two storeys
	1.5m for buildings of more than 1 storey if the side wall of the upper floor does not contain windows in habitable rooms
	2.3m for buildings of more than one storey if the side wall of the upper floor contains windows in habitable rooms
	Where a site has vehicular access from the front only, one side yard setback shall be a minimum of 3.0m to accommodate a driveway for vehicular passage to the rear of the property except where an attached garage or carport is provided.
Rear Yard (Minimum):	7.60m
Site Coverage (Maximum):	40%
	The maximum site coverage may be increased to 50% at the discretion of the Development Authority, provided it is demonstrated that the net runoff from the property is the equivalent to the runoff generated at 40%.
Floor Area (Minimum):	120m ²

10.5 'R-1B' LOW DENSITY RESIDENTIAL

Purpose

10.5.1 This district is generally intended to accommodate single detached dwellings where the lots and dwellings are larger than those found in the R-1C District, but smaller than those found in the R-1A District, thereby allowing for a broad mix of housing sizes in the community.



Uses

10.5.2 Permitted and Discretionary Uses for the R-1B District are outlined in Table 10.5.1.

Table 10.5.1 Permitted and Discretionary Uses

Permitted Uses	Discretionary Uses	
 Accessory Building Home Office Single Detached Dwelling Duplex, one unit per lot 	 Accessory Use Bed & Breakfast Boarding or Lodging House Day Care Facility 	
 Park 	Family Care Facility	
Private Swimming Pool	Home Occupation	
Public Utility, not containing an office	Places of Worship	
Entrance Feature Sign	Secondary Suite	

10.5.3 Other uses which, in the opinion of the Municipal Planning Commission, are similar to the permitted or discretionary uses and which conform to the general purpose and intent of this district shall be considered a Discretionary Use.

Site Standards

10.5.4 In addition to the Regulations contained in Sections 6 and 7, standards which shall apply to every development in the R-1B District are outlined in Table 10.5.2.

Additional Requirements

Fascia Sign

- 10.5.5 A two-car parking area shall be provided to the rear, side or front of the dwelling and may take the form of a garage or carport. In the case of a dwelling fronting onto an arterial road, the parking area shall access from the lane where one is provided.
- 10.5.6 The following regulations shall apply to duplexes:
 - a) If an application for a duplex development is not made within five years of plan registration, or if 50% of the lots within the subdivision have been developed, the Municipal Planning Commission may consider a request to allow single detached dwelling development on any duplex site;

- b) Design techniques including, but not limited to, the use of sloped roofs, variations in building setbacks and articulation of building façades, shall be employed to minimize the perception of repetition when viewed from adjacent residential areas and roadways; and
- c) Building finishes shall be compatible with the exterior finishing materials and colours typical of adjacent single detached Housing.

Table 10.5.2 Site Standards

Regulation	Standard
Site Area (Minimum):	The product of the minimum Site Depth and Site Width.
Site Width (Minimum):	15.0m for internal lot with lane 16.0m for internal lot without lane
	18.0m for corner and double fronting lots with lane
	19.0m for corner and double fronting lots without lane
	For duplexes, site width applies to the combined width of both lots.
	For irregular and pie-shaped lots, site width shall be measured from the point of the minimum front yard setback.
Site Depth (Minimum):	34.0m
Front Yard (Minimum):	6.0m to the garage entry, or 4.0m to the dwelling unit, or 4.0m to the building where a side, angled, or curved approach is provided to an attached garage, provided adequate maneuvering space is provided on the property or a joint access agreement is provided on neighbouring property, or 7.6m for any dwelling or garage on collector or arterial roads. For corner and double fronting lots, the regulations may be varied at the discretion of the Development Authority.
Side Yard (Minimum):	1.5m for buildings of less than two storeys
	1.5m for buildings of more than 1 storey if the side wall of the upper floor does not contain windows in habitable rooms
	2.3m for buildings of more than one storey if the side wall of the upper floor contains windows in habitable rooms
	Where a site has vehicular access from the front only, one side yard setback shall be a minimum of 3.0m to accommodate a driveway for vehicular passage to the rear of the property except where an attached garage or carport is provided.
Rear Yard (Minimum):	7.6m
Site Coverage (Maximum):	40%
	Notwithstanding the above, the maximum site coverage requirement may be increased to 50% at the discretion of the Development Authority, provided it is demonstrated that the net runoff from the property is the equivalent to the runoff generated at 40%.
Floor Area (Minimum):	95m ²

10.6 'R-1C' LOW DENSITY RESIDENTIAL

Purpose

10.6.1 This district is generally intended to accommodate single detached dwellings in areas where the lots and dwellings are smaller than those found in R-1A and R-1B Districts, thereby allowing for a broad mix of housing sizes in the community.

Uses

10.6.2 Permitted and Discretionary Uses for the R-1-C District are outlined in Table 10.6.1.

Table 10.6.1 Permitted and Discretionary Uses

Permitted Uses	Discretionary Uses
Accessory Building	Accessory Use
Home Office	Bed & Breakfast
Single Detached Dwelling	Boarding or Lodging House
 Duplex, one unit per lot 	Day Care Facility
Park	Family Care Facility
Private Swimming Pool	Home Occupation
Public Utility, not containing an office	Places of Worship

- Secondary Suite
- 10.6.3 Other uses which, in the opinion of the Municipal Planning Commission, are similar to the permitted or discretionary uses and which conform to the general purpose and intent of this district shall be considered a Discretionary Use.

Site Standards

٠

10.6.4 In addition to the Regulations contained in Sections 6 and 7, standards which shall apply to every development in the R-1C District are outlined in Table 10.6.2.

Additional Requirements

- 10.6.5 A two-car parking area shall be provided to the rear, side or front of the dwelling and may take the form of a garage or carport. In the case of a dwelling fronting onto an arterial road, the parking area shall access from the lane where one is provided.
- 10.6.6 The following regulations shall apply to duplexes:

Entrance Feature Sign

Fascia Sign

- 10.6.7 If an application for a duplex development is not made within five years of plan registration, or if 50% of the lots within the subdivision have been developed, the Municipal Planning Commission may consider a request to allow single detached dwelling development on any duplex site;
 - a) Design techniques including, but not limited to, the use of sloped roofs, variations in building setbacks and articulation of building façades, shall be employed to minimize the perception of repetition when viewed from adjacent residential areas and roadways; and

b) Building finishes shall be compatible with the exterior finishing materials and colours typical of adjacent single detached Housing.

Table 10.6.2 Site Standards

Regulation	Standard
Site Area (Minimum):	The product of the minimum Site Depth and Site Width.
Site Width (Minimum):	12.0m for internal lot with lane
	14.5m for internal lot without lane
	15.0m for corner and double fronting lots with lane
	17.5m for corner and double fronting lots without lane
	For duplexes, site width applies to the combined width of both lots.
	For irregular and pie-shaped lots, Site Width shall be measured from the point of the minimum front yard setback.
Site Depth (Minimum):	34.0m
Front Yard (Minimum):	6.0m to the garage entry, or 4.0m to the dwelling unit, or 4.0m to the building where a side, angled, or curved approach is provided to an attached garage, provided adequate maneuvering space is provided on the property or a joint access agreement is provided on neighbouring property, or 7.6m for any dwelling or garage on collector or arterial roads. For corner and double fronting lots, the regulations may be varied at the discretion of the Development Authority.
Side Yard (Minimum):	1.5m for buildings of less than two storeys
	1.5m for buildings of more than 1 storey if the side wall of the upper floor does not contain windows in habitable rooms
	2.3m for buildings of more than one storey if the side wall of the upper floor contains windows in habitable rooms
	Where a site has vehicular access from the front only, one side yard setback shall be a minimum of 3.0m to accommodate a driveway for vehicular passage to the rear of the property except where an attached garage or carport is provided.
Rear Yard (Minimum):	7.6m
Site Coverage (Maximum):	40%.
	Notwithstanding the above, the maximum site coverage requirement may be increased to 50% at the discretion of the Development Authority, provided it is demonstrated that the net runoff from the property is the equivalent to the runoff generated at 40%.
Floor Area (Minimum):	62m ²

10.7 'R-ER' ESTATE RESIDENTIAL

Purpose

10.7.1 This district is generally intended to accommodate single detached residential dwellings on large lots, in a country setting where minimal urban standards are provided.



Uses

10.7.2 Permitted and Discretionary uses for the R-ER District are outlined in Table 10.7.1.

Table 10.7.1 Permitted and Discretionary Uses

Permitted Uses	Discretionary Uses	
Accessory BuildingHome Office	Accessory UseBed & Breakfast	
Single Detached Dwelling	Boarding or Lodging House	
• Park	Day Care Facility	
Private Swimming Pool	Family Care Facility	
Public Utility, not containing an office	Home Occupation	
Entrance Feature Sign	Places of Worship	
Fascia Sign	Secondary Suite	

10.7.3 Other uses which, in the opinion of the Municipal Planning Commission, are similar to the permitted or discretionary uses and which conform to the general purpose and intent of this district shall be considered a Discretionary Use.

Site Standards

10.7.4 In addition to the Regulations contained in Sections 6 and 7, standards which shall apply to every development in the R-ER District are outlined in Table 10.7.2.

Additional Regulations

10.7.5 A two-car parking area shall be provided to the rear, side or front of the dwelling and may take the form of a garage or carport. In the case of a dwelling fronting onto an arterial road, the parking area shall access from the lane where one is provided.

able 10.7.2 Site Standards	
Regulation	Standard
Site Area (Minimum):	2280m ²
Site Width (Minimum):	30.0m For irregular and pie-shaped lots, Site Width shall be measured from the point of the minimum front yard setback.
Site Depth (Minimum):	60.0m
Front Yard (Minimum):	12.0m For corner and double fronting lots, may be varied at the discretion of the Development Authority.
Side Yard (Minimum):	2.3m Where a site has vehicular access from the front only, one side yard setback shall be a minimum of 3.0m to accommodate a driveway for vehicular passage to the rear of the property except where an attached garage or carport is provided.
Rear Yard (Minimum):	7.6m
Site Coverage (Maximum):	40%
Floor Area (Minimum):	140m ²

Table 10.7.2 Site Standards

10.8 'R-2' DUPLEX RESIDENTIAL

Purpose

10.8.1 This district is generally intended to accommodate the development of duplex dwellings in a concentrated form.



Uses

10.8.2 Permitted and Discretionary Uses for R-2 District are outlined in Table 10.8.1.

Table 10.8.1 Permitted and Discretionary Uses

•	Accessory Building

Home Office

Permitted Uses

- Duplex, one unit per lot
- Park
- Private Swimming Pool
- Public Utility, not containing an office
- Entrance Feature Sign
- Fascia Sign

Discretionary Uses

- Accessory Use
- Bed & Breakfast
- Boarding or Lodging House
- Day Care Facility
- Family Care Facility
- Home Occupation
- Places of Worship
- Secondary Suite
- 10.8.3 Other uses which, in the opinion of the Municipal Planning Commission, are similar to the permitted or discretionary uses and which conform to the general purpose and intent of this district shall be considered a Discretionary Use.

Site Standards

10.8.4 In addition to the Regulations contained in Sections 6 and 7, standards which shall apply to every development in the R-2 District are outlined in Table 10.8.2

Additional Requirements

10.8.5 A two-car parking area shall be provided to the rear, side or front of the dwelling and may take the form of a garage or carport. In the case of a dwelling fronting onto an arterial road, the parking area shall access from the lane where one is provided.

able 10.8.2 Site Standards	
Regulation	Standard
Site Area (Minimum):	The product of the minimum Site Depth and Site Width.
Site Width (Minimum):	15.0m for internal lot with lane
	16.0m for internal lot without lane
	17.0m for corner and double fronting lots with lane
	18.0m for corner and double fronting lots without lane
	For duplexes, site width applies to the combined width of both lots.
	For irregular and pie-shaped lots, Site Width shall be measured from the point of the minimum front yard setback.
Site Depth (Minimum):	34.0m
Front Yard (Minimum):	6.0m to the garage entry, or 4.0m to the dwelling unit, or 4.0m to the building where a side, angled, or curved approach is provided to an attached garage, provided adequate maneuvering space is provided on the property or a joint access agreement is provided on neighbouring property, or 7.6m for any dwelling or garage on collector or arterial roads.
	For corner and double fronting lots, the regulations may be varied at the discretion of the Development Authority.
Side Yard (Minimum):	1.5m for buildings of less than two storeys
	1.5m for buildings of more than 1 storey if the side wall of the upper floor does not contain windows in habitable rooms
	2.3m for buildings of more than one storey if the side wall of the upper floor contains windows in habitable rooms
	Where a site has vehicular access from the front only, one side yard setback shall be a minimum of 3.0m to accommodate a driveway for vehicular passage to the rear of the property except where an attached garage or carport is provided.
Rear Yard (Minimum):	7.6m
Site Coverage (Maximum):	40%

Table 10.8.2 Site Standards

10.9 'R-3' MEDIUM DENSITY RESIDENTIAL

Purpose

10.9.1 This district is intended to provide a variety of low to medium density multiple family housing. The dwelling forms shall be of a low profile with all units having direct access to grade.

Uses

10.9.2 Permitted and Discretionary Uses for R-3 District are outlined in Table 10.9.1.

Table 10.9.1 Permitted and Discretionary Uses

Permitted Uses

- Accessory Building
- Cluster Housing
- Duplex
- Fourplex
- Home Office
- Park
- Town Housing
- Triplex
- Private Swimming Pool
- Public Utility, not containing an office
- Entrance Feature Sign
- Fascia Sign

Discretionary Uses

- Accessory Use
- Bed & Breakfast
- Boarding or Lodging House
- Day Care Facility
- Family Care Facility
- Home Occupation
- Single Detached Dwelling
- Places of Worship
- 10.9.3 Other uses which, in the opinion of the Municipal Planning Commission, are similar to the permitted or discretionary uses and which conform to the general purpose and intent of this district shall be considered a Discretionary Use.

Site Standards

10.9.4 In addition to the Regulations contained in Sections 6 and 7, standards which shall apply to every development in the R-3 District are outlined in Table 10.9.2.

Additional Regulations

- 10.9.5 Notwithstanding Sections 7.2 and 10.9.4, developments in this district may have a zero side yard, provided that performance and development standards found under Section 6.17 are adhered to.
- 10.9.6 All drainage shall be contained to pre-development rates, or as otherwise approved by the Development Authority.



Table	10.9.2	Site	Standards
-------	--------	------	-----------

Regulation	Standard
Site Area (Minimum):	408m ²
Site Width (Minimum):	12.0m
Site Depth (Minimum):	34.0m
Front Yard (Minimum):	4.0m For corner lots these regulations may be varied at the discretion of the Development Authority.
Side Yard (Minimum):	 4.0m or ½ the building height, whichever is greater, for Town Housing Cluster Housing, Fourplex or similar developments. 1.5m for single detached dwellings and duplexes of less than 2 storeys 2.3m for single detached dwellings and duplexes of 2 storeys or more.
Rear Yard (Minimum):	7.6m
Site Coverage (Maximum):	60% for buildings
Building Height (Maximum):	11.0m or $2\frac{1}{2}$ storeys, whichever is greater
Density (Maximum):	 40 units/ha 50 units/ha where any one or more of the following are provided: Greenroofs; At least 10% of the units are controlled, managed or owned by non-profit housing groups providing affordable housing; Guaranteed or time limitedrental units with rent control mechanism; Housing for people with special needs; Provision of accessible or adaptive units; Preservation of heritage structures, and child care facilities. Combined with any one or more of the following: LEED equivalent building designs; Underground parking; Open spaces, plazas; Preserving a site's unique environmental attributes, and

10.10 'R-4' HIGH DENSITY RESIDENTIAL

Purpose

10.10.1 This district is intended to provide a variety of high density housing. This district will normally be located abutting collector and arterial roadways to reduce the impact of higher density development upon single detached residential districts.



Uses

10.10.2 Permitted and Discretionary Uses for R-4 District are outlined in Table 10.10.1.

Table 10.10.1 Permitted and Discretionary Uses

 Accessory Building Apartments Cluster Housing Home Office Park Accessore Accessore Assisted Boarding Day Care Family Care
 Town Housing Private Swimming Pool Public Utility, not containing an office Entrance Feature Sign Fascia Sign Fourplex Fourplex<!--</th-->

10.10.3 Other uses which, in the opinion of the Municipal Planning Commission, are similar to the permitted or discretionary uses and which conform to the general purpose and intent of this district shall be considered a Discretionary Use.

Site Standards

10.10.4 In addition to the Regulations contained in Sections 6 and 7, standards which shall apply to every development in the R-4 District are outlined in Table 10.10.2.

Additional Regulations

- 10.10.5 A parking area shall be provided to the rear or side of the building(s), underground, and shall be located to the satisfaction of the Development Authority.
- 10.10.6 Notwithstanding any other section of this bylaw, uses and buildings, which are accessory to the principal, permitted or discretionary uses in this district may have a zero side yard, subject to the discretion of the Development Authority.
- 10.10.7 All drainage shall be contained to pre-development rates, or as otherwise approved by the Development Authority.

ble 10.10.2 Site Standards			
Regulation	Standard		
Site Area (Minimum):	Product of Minimum Site Width and Site Depth.		
Site Width (Minimum):	22.0m for internal lots. 27.0m for corner or double fronting lots.		
Site Depth (Minimum):	38.0m		
Front Yard (Minimum):	6.0m for 1 and 2 storey building 7.6m for 3 or more storeys.		
Side Yard (Minimum):	3.0m or $\frac{1}{2}$ the building wall height, whichever is greater.		
Rear Yard (Minimum):	7.6m		
Site Coverage (Maximum):	60% for buildings		
Floor Area (Minimum):	79.0m ² for duplex dwelling		
Building Height (Maximum):	18.0m or 5 storeys, whichever is greater.		
Density (Maximum):	 87 units/ha. 120 units/ha where any one or more of the following are provided: Greenroofs: At least 10% of the units are controlled, managed or owned by non-profit housing groups providing affordable housing; Guaranteed or time limited rental units with rent control mechanism; Housing for people with special needs; Provision of accessible or adaptive units; Preservation of heritage structures, and Child care facilities. Combined with any one or more of the following: LEED equivalent building designs; Underground parking; Open spaces, plazas; 		

Table 10.10.2 Site Standards

10.11 'R-MHS' MANUFACTURED HOME/SITE BUILT

Purpose

10.11.1 This district is generally intended to accommodate a mixture of low density dwellings and manufactured homes. The rationale of the R-MHS District is to provide an opportunity for those manufactured and modular homes, which are of a higher quality of construction and appearance to coexist within a low density residential District.

Uses

10.11.2 Permitted and Discretionary Uses for R-MHS' District are outlined in Table 10.11.1.

Table 10.11.1 Permitted and Discretionary Uses

Permitted Uses		
•	Accessory Building	
•	Duplex	
•	Home Office	

- Manufacture dillare a
- Manufactured Home, one unit per lot
- Single Detached Dwelling
- Park
- Private Swimming Pool
- Public Utility, not containing an office
- Entrance Feature Sign
- Fascia Sign

Discretionary Uses

- Accessory Use
- Boarding or Lodging House
- Day Care Facility
- Family Care Facility
- Home Occupation
- Places of Worship
- Secondary Suite
- 10.11.3 Other uses which, in the opinion of the Municipal Planning Commission, are similar to the permitted or discretionary uses and which conform to the general purpose and intent of this district shall be considered a Discretionary Use.

Site Standards

10.11.4 In addition to the Regulations contained in Sections 6 and 7, standards which shall apply to every development in the R-MHS District are outlined in Table 10.11.2.



Regulation	Standard
Site Area (Minimum):	Product of Minimum Site Width and Site Depth.
Site Width (Minimum):	12.0m for internal lot with lane
	13.0m for internal lot without lane
	13.0m for corner or double fronting lot with lane
	14.0m for corner or double fronting lot without lane
	For duplexes, site width applies to the combined lot width of both units.
	For irregular and pie-shaped lots, Site Width shall be measured from the point of the minimum front yard setback.
Site Depth (Minimum):	34.0m
Front Yard (Minimum):	4.0m for dwelling unit
	6.0m for attached or detached garage
	The Development Authority may vary these regulations for corner and double fronting lots.
Side Yard (Minimum):	1.5m for buildings of less than two storeys
	2.3m for buildings two storeys or more
	1.5m for buildings of more than 1 storey if the side wall of the upper floor does not contain windows in habitable rooms
	2.3m for buildings of more than one storey if the side wall of the upper floor contains windows in habitable rooms
	Where a site has vehicular access from the front only, one side yard setback shall be a minimum of 3.0m to accommodate a driveway for vehicular passage to the rear of the property except where an attached garage or carport is provided.
Rear Yard (Minimum):	3.0m
Site Coverage (Maximum):	45%
Floor Area (Minimum):	80.0m ²
Building Height (Maximum):	11.0m or 2 ¹ / ₂ storeys, whichever is greater

Table 10.11.2 Site Standards

Additional Regulations

- 10.11.5 A two-car parking area shall be provided to the rear, side or front of the dwelling. Where a lot fronts onto an arterial roadway, access to the parking area shall be from the lane, where one is provided.
- 10.11.6 Development Requirements:
 - a) A development permit shall be required prior to the placement of a manufactured home, and the applicant is subject to all requirements of this Bylaw;
 - Each manufactured home shall have Canadian Standards Association (CSA) certification or the equivalent, satisfactory to the Development Authority. Proof of this shall be submitted with the application;
 - c) The Development Authority may require that current photographs showing all sides of the manufactured home be submitted with the application; and
 - d) A development permit shall not be issued for placement of any unit that was manufactured more than ten (10) years prior to the application of the permit.
- 10.11.7 Manufactured home Stand and Skirting:
 - a) Each manufactured home shall be securely attached to a permanent foundation; and
 - b) The crawl space between the structure and ground of each Manufactured home shall be suitably enclosed from view by skirting, or another means satisfactory to the Development Authority, within thirty (30) days of placement of the unit. Axles, wheels and trailer hitches shall be removed.
- 10.11.8 All accessory structures or additions to a manufactured home shall be of equivalent quality or better than that of the manufactured home, to the satisfaction of the Development Authority.

10.12 'R-MHP' RESIDENTIAL MANUFACTURED HOME PARK

Purpose

10.12.1 This district is generally intended to provide for manufactured homes. The district will be applied in those areas where there will be no negative impact on abutting existing land uses. New parks, which are developed, shall be serviced by town water and sewer services in the park area. The district accommodates the provision of common laundry facilities, common storage areas, park office, designated small unit sites, additions to manufactured homes, and a park office.



Uses

10.12.2 Permitted and Discretionary Uses for R-MHP' District are outlined in Table 10.12.1.

Table 10.12.1 Permitted and Discretionary Uses

Permitted Uses

- Accessory Building
- Home Office
- Park
- Manufactured Home, 62.0m² or greater
- Manufactured Home Park
- Private Swimming Pool
- Public Utility, not containing an office
- Entrance Feature Sign
- Fascia Sign

Discretionary Uses

- Accessory Use
- Boarding or Lodging House
- Day Care Facility
- Family Care Facility
- Home Occupation
- Manufactured Home, less than 62.0m²
- Places of Worship
- Social Centre
- 10.12.3 Other uses which, in the opinion of the Municipal Planning Commission, are similar to the permitted or discretionary uses and which conform to the general purpose and intent of this district shall be considered a Discretionary Use.

Site Standards

10.12.4 In addition to the Regulations contained in Sections 6 and 7, standards which shall apply to every development in the R-MHP District are outlined in Table 10.12.2.

Table 10.12.2 Site Standards

Regulation	Standard
Manufactured Home Park Site Area	2.0 ha minimum and 10.0 ha maximum
Site Area (Minimum):	372m ² for single wide manufactured home 437m ² for double wide manufactured home 100m ² for small unit site The boundaries of each site shall be clearly marked by permanent markers.
Site Width (Minimum):	12.5m for single wide manufactured home14.5m for double wide manufactured home6.0m for small unit site.
Site Depth (Minimum):	31.0m for single wide or double wide manufactured home 15.0m for small unit site
Front Yard (Minimum):	3.0m to abutting lot line from a lot abutting a street or public space.
Side Yard (Minimum):	 5.0m between manufactured homes, or 3m between Manufactured Homes manufactured after 1981, where fire hydrants have been installed to WCT standards. Manufactured homes may be placed on a zero lot line provided there is 5.0m to the abutting lot line from either one of the long sides containing the main entrance door. No side yard is required from the opposite side yard. 3.0m for units having a date of manufacture after 1981 and where fire hydrants have been installed to Whitecourt standards.
Rear Yard (Minimum):	1.5m6.0m where a manufactured home backs onto a public street or thoroughfare.
Site Coverage (Maximum):	45% of a manufactured home unit site.
Floor Area (Minimum):	62.0m ²

Regulation	Standard
Separation Distance (Minimum):	No part of a manufactured home or enclosed addition manufactured before 1982 shall be located within 5.0m of another Manufactured home or its attachments.
	No part of a manufactured home or enclosed addition manufactured after 1981 shall be located within 3.0m of another manufactured home or its attachments.

Additional Regulations

- 10.12.5 Prior to the granting of a development permit for a manufactured home park, the applicant shall enter into an agreement with Whitecourt, specifying the respective obligations to be assumed by the applicant and Whitecourt regarding:
 - a) The establishment, operation and maintenance of services during the life of the manufactured home park, with respect to:
 - i) storm sewers, ditches;
 - ii) sanitary sewers, water, power and gas services;
 - iii) roadways, sidewalks, walkways, curbs and easements;
 - iv) landfill services;
 - v) snow clearance;
 - vi) garbage collection;
 - vii) firefighting facilities;
 - viii) parks, playgrounds and buffers;
 - ix) street lighting;
 - x) architectural controls; and
 - xi) any other service deemed necessary by Council;
 - b) The standards of construction for water distribution, fire mains, sewer and storm water systems, utilities, and heating fuel services;
 - c) The manner in which the costs of the above services are to be met or recovered;
 - d) Periods of time for the completion of construction or installation of facilities; and
 - e) Such other matters as may be deemed necessary by Council.
- 10.12.6 Development Requirements:
 - Each manufactured home within the manufactured home park shall have CSA certification or the equivalent to the satisfaction of the Development Authority. Proof of this shall be submitted with the application, and include year of construction and serial number;
 - b) Utilities shall be underground and roads shall be paved to Town of Whitecourt standards;

- Manufactured homes and all community facilities in a manufactured home park shall be connected by safe, convenient, hard-surfaced pedestrian walkways, which shall be at least 1.0m in width; and
- d) For manufactured home parks containing over fifty sites, two separate means of access shall be provided. In manufactured home parks under one hundred sites, this may be in the form of a boulevard road with a central dividing strip so that in the event of blockage on one side, the other side is available for two-way emergency traffic.
- 10.12.7 A separate lighted storage area of 14.0m² per manufactured home lot shall be provided for the storage of seasonal recreational equipment and other equipment not capable of being stored on the manufactured home lot. Such storage areas shall be enclosed and screened by trees, landscape features, fencing, or a combination thereof.
- 10.12.8 Parking and Loading:
 - a) Two parking stalls shall be provided for each manufactured home lot; and
 - b) In addition to the requirement under Subsection (a), one stall for every five manufactured home lots shall be provided in the manufactured home park for common guest parking.
- 10.12.9 A minimum of 10% of the gross manufactured home park area shall be set aside for common amenity area, and no portion of any manufactured home lot shall be included in this open space.
- 10.12.10 Appearance:
 - a) All accessory buildings and structures such as ground level decks, porches, additions, skirting and storage facilities shall be factory pre-fabricated units, or of a quality equivalent thereof, so that the appearance, design and construction will complement the manufactured home;
 - b) Each application for a manufactured home park shall be accompanied by a landscaping and development plan to the satisfaction of the Development Authority;
 - c) The undercarriage of each manufactured home shall be screened from view by skirting or such other means satisfactory to the Development Authority; and
 - d) All areas of a manufactured home park not developed or occupied by park, roads, walkways, driveways, parking, buildings or other developed facilities, shall be grassed and landscaped by the developer or owner of the manufactured home park.

10.12.11 Internal Roads:

- a) Roads shall be provided in the manufactured home park to allow access to individual manufactured home stands as well as other facilities where access is required;
- b) These roads shall be privately owned and maintained and form part of the common area;
- c) The street system shall be designed to be compatible with existing municipal street and public utility systems;
- d) The street system shall provide convenient circulation by the use of local roads and properly located collector roads within the manufactured home park. Dead end roads shall be discouraged, however, where design alternatives are not available, a minimum of 16.8m radius for turnabouts shall be provided;

- e) If the public roadway, through which access to the manufactured home park is obtained, is paved, then the roads in the manufactured home park shall be paved. However, if the public roadway is not paved, then gravel streets may exist within the development. These roads must be a quality equal to or greater than 15.0 cm pit-run gravel overlaid by a 17.5 cm layer of crushed gravel; and
- f) A minimum right-of-way of 12.0m is required for all roads within the development.

10.12.12 Road Size Requirements:

- All entrance roads and collector roads with guest parking on both sides shall have a minimum of 10.8m width of finished surface. The need for collector roads, as well as the dimensions of such roads, is to be established at the discretion of the development approval authority. Sidewalks are to be provided running parallel to entrance streets and within the right-of-way;
- b) Collector roads with no parking 7.2m finished surface minimum;
- c) Minor roads with no parking 6.0m finished surface minimum; and
- d) The guide for variations in patterns is as follows:
 - i) 3.6m moving lane collector;
 - ii) 3.0m moving lane minor roads; and
 - iii) 1.8m main lane for parallel guest parking.
- 10.12.13 All roads shall be identified with street names.
- 10.12.14 Formal site planning should be designed to meet the conditions of each individual site. The existing topography, vegetation and drainage should be considered in the design of the park and with a view to maintaining the natural environment where possible. Attempts should be made to maintain as much of the existing natural vegetation, trees in particular, as possible. Under no conditions should a manufactured home development be built in a low-lying poorly drained area. The site plan and subsequent improvements required should provide facilities and amenities appropriate to the needs of the occupants. The site plan must also provide for adequate means of protection for the manufactured home park occupants from offensive developments by means of screening and spacing. All landscaping and screening of the boundaries of the manufactured home park shall be to the complete satisfaction of the Development Authority.

10.13 'C-1' CORE COMMERCIAL - DOWNTOWN

Purpose

10.13.1 This district is generally intended to provide for a wide variety of retail, office and service oriented commercial outlets, at higher densities than would normally be found in other parts of Whitecourt. It is intended is to reinforce the downtown as the primary business district within Whitecourt. The regulations within the Core Commercial - Downtown District are also intended to restrict those uses which may be considered obnoxious or those involving excessive outside storage of materials, goods, and equipment.



Uses

10.13.2 Permitted and Discretionary uses for the C-1 Core Commercial – Downtown District are outlined in Table 10.13.1.

Table 10.13.1 Permitted and Discretionary Uses

Permitted Uses

- Accessory Use
- Apartment
- Commercial School
- Eating and Drinking Establishment
- Government Service
- Hotel
- Park
- Personal Service Establishment
- Professional, Financial, Office, Health and Business Support Service
- Public Utility
- Retail Convenience
- Retail General
- Shopping Centre
- Theatre
- A-Board Sign
- Canopy Sign
- Fascia Sign
- Inflatable Sign
- Portable Sign
- Projecting Sign

Discretionary Uses

- Accessory Building
- Assisted Living Facility
- Boarding or Lodging House
- Day Care Facility
- Emergency Services Facility
- Funeral Home
- Gas Bar
- Laundromat
- Library

•

- Museum or Gallery
- Parking Lot
- Places of Worship
- Private Club or Lodge
- Recreational Facility, Indoor
- Secondary Suite
- Banner Sign
- Entrance Feature Sign
- Freestanding Sign
- Off-Site Portable Sign
- Roof Sign
- 10.13.3 Other uses which, in the opinion of the Municipal Planning Commission, are similar to the permitted or discretionary uses and which conform to the general purpose and intent of this district shall be considered a Discretionary Use.

Site Standards

10.13.4 In addition to the Regulations contained in Sections 6 and 7, standards which shall apply to every development in the C-1 District are outlined in Table 10.13.2.

Regulation	Standard
Site Area (Minimum):	Gas Bars: See Section 7.6.
	500.0m ² for all other uses notw requirements under Section 7.
Minimum Site Width (Minimum):	15.0m

Minimum Site Width (Minimum):	15.0m
Site Depth (Minimum):	33.0m
Front Yard (Minimum):	0.0m
Side Yard (Minimum):	0.0m
Rear Yard (Minimum):	0.0m
Site Coverage (Maximum):	100%
Building Height (Maximum):	18.0m or 5 storeys, whichever is greater

r uses notwithstanding any other

Urban Design Regulations

- 10.13.5 The design, siting, external finish, architectural appearance of all buildings, including any accessory buildings or structures and signs shall, to the satisfaction of the Development Authority, comply with the "Stone and Wood" theme described in the Whitecourt Vitalization Plan.
- 10.13.6 Building faces fronting Downtown streets shall be at least 20% wood or stone, to the satisfaction of the Development Authority.
- 10.13.7 There shall be general conformity in such matters with respect to abutting buildings and that there may be adequate protection afforded to the amenities of the abutting residential properties.
- 10.13.8 The ground floor shall provide transparent building materials to allow pedestrian interaction. The minimum width of the transparent façade shall be 50% of the parcel frontage or the building frontage, as appropriate.
- 10.13.9 The main building entrance to the building shall be architecturally significant and clearly distinguished from individual retail entrances via use of projections, canopies or similar architectural treatment. The ground floor shall provide multiple retail entrances.
- 10.13.10 The building façades shall provide vertical articulation at regular intervals using methods such as recesses, projections and a variety in colours/textures in order to avoid monotony.
- 10.13.11 Blank façades should be minimized to the satisfaction of the Development Authority.

10.13.12 Large scale retail outlets or shopping centers may be considered provided the buildings are designed in an urban format with zero lot lines where parking areas are located at the rear of buildings. The ground floors fronting public street shall provide multiple entrances and shall include small scale retail units.

Additional Regulations

- 10.13.13 Additional parking for accessory residential suites may not be required if the parking provided for the principal use meets or exceeds the amount that would be required for the residential use alone.
- 10.13.14 No person shall display goods, products, materials or equipment outside of a building except with written permission of the Development Authority.
- 10.13.15 All areas of a site not covered by buildings, parking or vehicular maneuvering areas shall be landscaped to the satisfaction of the Development Authority.
- 10.13.16 Residential suites developed as an accessory to commercial development shall:
 - a) Have an at-grade entrance independent of any commercial use;
 - b) with the exception of an entrance, not front onto a public road at ground level;
 - c) Have a minimum floor area of 50m², and
 - d) Not interfere with the commercial nature of the District.

10.14 'C-2' SERVICE COMMERCIAL

Purpose

10.14.1 This district is generally intended to provide for a wide variety of retail and service oriented commercial outlets, which require larger tracts of land for outside storage and display of goods and services, at lower densities than would be found under the C-1 District.



Uses

10.14.2 Permitted and Discretionary uses for the C-2 – Service Commercial District are outlined in Table 10.14.1.

Table 10.14.1 Permitted and Discretionary Uses

Permitted Uses		Disc
•	Accessory Use	•
•	Automotive Vehicle Sales and Rental	•
•	Car Wash Establishment	•
٠	Drive-Through Business	•
٠	Eating and Drinking Establishment	•
٠	Gas Bar	•
٠	Hotel	•
٠	Laundromat	•
٠	Park	•
٠	Personal Service Establishment	•
٠	Public Utility	•
٠	Retail – General	
٠	Service Station	•
٠	A-Board Sign	•
٠	Canopy Sign	•
٠	Fascia Sign	•
٠	Freestanding Sign	•
٠	Inflatable Sign	•
٠	Off-Site Portable Sign	•
٠	Portable Sign	•
٠	Projecting Sign	
•	Roof Sign	

iscretionary Uses

- Automotive Vehicle Repair and Service
- Accessory Building
- Commercial School
- Day Care Facility
- Fleet Service
- Funeral Home
- Greenhouse
- Hospital
- Museum or Gallery
- Parking Lot
- Professional, Financial, Office, Health and Business Support Service
- Recreational Facility, Indoor
- Retail Convenience
- Shopping Centre
- Veterinary Clinic
- Wholesale Establishment
- Banner Sign
- Billboard Sign
- Entrance Feature Sign
- 10.14.3 Other uses which, in the opinion of the Municipal Planning Commission, are similar to the permitted or discretionary uses and which conform to the general purpose and intent of this district shall be considered a Discretionary Use.

Site Standards

10.14.4 In addition to the Regulations contained in Sections 6 and 7, standards which shall apply to every development in the C-2 District are outlined in Table 10.14.2.

Table 10.14.2 Site Standards

Regulation	Standard
Site Area (Minimum):	Gas Bars and Service Stations: See Section 7.6.
	750m ² for all other uses notwithstanding any requirements under Section 7 and where a Site means an area of land consisting of one or more abutting lots.
Site Width (Minimum):	25.0m
Site Depth (Minimum):	30.0m
Front Yard (Minimum):	None required except as specified under Section 6.4.
Side Yard (Minimum):	For sites bounded on both sides by a commercial or industrial District, one side yard of 6.0m.
	For all other sites, 3.0m or half the building height to a maximum of 6.0m, whichever is greater.
Rear Yard (Minimum):	3.0m or half the building height to a maximum of 6.0m, whichever is greater for sites abutting a residential District.
	None required in all other cases.
Site Coverage (Maximum):	60% for buildings
Building Height (Maximum):	18.0m or 5 storeys, whichever is greater

- 10.14.5 All required parking shall be provided on the development site.
- 10.14.6 Landscaping and Screening:
 - a) All areas of a site not covered by buildings, storage, parking or vehicular maneuvering areas shall be landscaped to the satisfaction of the Development Authority; and
 - b) The Development Authority may require that those side and rear yards abutting residential Districts be screened by means of a fence or landscaping, or both.
- 10.14.7 The siting and appearance of all buildings or improvements, and the landscaping of the site shall be to the satisfaction of the Development Authority in order that there shall be general conformity in such matters as abutting and accessory buildings, and that there may be adequate protection afforded to the amenities of abutting buildings and property.

- 10.14.8 Outdoor Storage and Display:
 - a) There shall be no outside storage of goods, products, materials, or equipment permitted within the front yard setback of this district;
 - b) Outside storage of goods, products, materials, or equipment shall be screened from public thoroughfares to the satisfaction of the Development Authority; and
 - c) When part of the site is to be used for the temporary outdoor display of goods or products for sale, lease or hire, such display shall be arranged and maintained in a neat and tidy manner, and shall not, in the opinion of the Development Authority:
 - i) Unduly interfere with the amenities of the District; or
 - ii) Materially interfere with or affect the use, enjoyment or value of neighbouring properties.
- 10.14.9 The design, siting, external finish, architectural appearance of all buildings, including any accessory buildings or structures and signs shall, to the satisfaction of the Development Authority, comply with the "Stone and Wood" theme described in the Whitecourt Vitalization Plan.
- 10.14.10 Building faces fronting Downtown streets shall be at least 20% wood or stone, to the satisfaction of the Development Authority.

10.15 'C-3' HIGHWAY COMMERCIAL

Purpose

10.15.1 This district is generally intended to provide for a range of commercial uses to serve the traveling and local public using highways.

Uses

10.15.2 Permitted and Discretionary uses for the C-3 – Highway Commercial District are outlined in Table 10.15.1.

Table 10.15.1 Permitted and Discretionary Uses

Permitted Uses

- Accessory Use
- Automotive Vehicle Repair and Service
- Automotive Vehicle Sales and Rental
- Eating and Drinking Establishment
- Gas Bar
- Hotel
- Motel
- Park
- Personal Service Establishment (only within a Hotel/Motel, accessible from inside building)
- Public Utility
- Service Station
- Travel Information Centre
- Retail Convenience
- A-Board Sign
- Billboard Sign
- Canopy Sign
- Fascia Sign
- Inflatable Sign
- Off-Site Portable Sign
- Portable Sign
- Projecting Sign

Discretionary Uses

- Accessory Building
- Bulk Fuel and Chemical Storage and Distribution
- Corporate Head Office Bylaw 1506-6 Nov. 26, 2018
- Emergency Services Facility
- Fleet Service
- Hospital
- Laundromat
- Museum or Gallery
- Manufactured Home Sales and Service
- Parking Lot
- Recreational Facility, Indoor
- Recreational Facility, Outdoor
- Retail General (Max 190m² of Public Access, Sales and Display Area)
- Veterinary Clinic
- Wholesale Establishment
- Banner Sign
- Entrance Feature Sign
- Freestanding Sign
- Roof Sign
- 10.15.3 Other uses which, in the opinion of the Municipal Planning Commission, are similar to the permitted or discretionary uses and which conform to the general purpose and intent of this district shall be considered a Discretionary Use.

Site Standards

10.15.4 In addition to the regulations outlined in Sections 6 and 7, the standards outlined in Table 10.15.2 shall apply to all development in the C-3 District.



Regulation	Standard
Site Area (Minimum):	Gas Bars and Service Stations: See Section 7.6.
	1000.0m ² for all other uses.
Front Yard (Minimum):	6.0m
	There shall be no parking, loading, storage, or any other similar use permitted within 3.0m of the front yard property line.
Side Yard (Minimum):	3.0m
Rear Yard (Minimum):	6.0m
Site Coverage (Maximum):	50% for buildings
Building Height (Maximum):	15.0m or 4 storeys, whichever is greater

Table 10.15.2 Site Standards

- 10.15.5 All required parking shall be provided on the development site.
- 10.15.6 The number and design of any access provided to a highway from a development or service road shall be to the satisfaction of the Development Authority and Alberta Transportation.
- 10.15.7 Landscaping and Screening:
 - a) All areas of a site not covered by buildings, storage, parking or vehicular maneuvering areas shall be landscaped to the satisfaction of the Development Authority; and
 - b) Fencing shall be provided abutting to all residential or reserve properties, to the satisfaction of the Development Authority.
- 10.15.8 Outdoor Storage and Display:
 - a) There shall be no outside storage of goods, products, materials, or equipment permitted within the front yard setback of this district;
 - b) Outside storage of goods, products, materials, or equipment shall be screened from public thoroughfares to the satisfaction of the Development Authority; and
 - c) When part of the site is to be used for the temporary outdoor display of goods or products for sale, lease or hire, such display shall be arranged and maintained in a neat and tidy manner, and shall not, in the opinion of the Development Authority;
 - i) Unduly interfere with the amenities of the District; or
 - ii) Materially interfere with or affect the use, enjoyment or value of neighbouring properties.
- 10.15.9 The design, siting, external finish, architectural appearance of all buildings, including any accessory buildings or structures and signs shall, to the satisfaction of the Development Authority, comply with the "Stone and Wood" theme described in the Whitecourt Vitalization Plan.
- 10.15.10 Building faces fronting Highway 43 shall be at least 20% wood or stone, to the satisfaction of the Development Authority.

10.16 'C-4' NEIGHBOURHOOD COMMERCIAL

Purpose

10.16.1 This district is generally intended to provide for local retail and service outlets which provide for the sale of a variety of goods and services, and the trading area of which is served by the abutting residential neighbourhoods.



Uses

10.16.2 Permitted and Discretionary uses for the C-4 – Neighbourhood Commercial District are outlined in Table 10.16.1.

Table 10.16.1 Permitted and Discretionary Uses

Permitted Uses	Discretionary Uses
 Accessory Use Retail - Convenience Day Care Facility Park Public Utility A-Board Sign Canopy Sign Fascia Sign Freestanding Sign Portable Sign Projecting Sign 	 Accessory Building Eating and Drinking Establishment Gas Bar Laundromat Parking Lot Personal Service Establishment Recreational Facility, Indoor Banner Sign Entrance Feature Sign
Fascia SignFreestanding Sign	Banner Sign

10.16.3 Other uses which, in the opinion of the Municipal Planning Commission, are similar to the permitted or discretionary uses and which conform to the general purpose and intent of this district shall be considered a Discretionary Use.

Site Standards

10.16.4 In addition to the Regulations contained in Sections 6 and 7, standards which shall apply to every development in the C-4 District are outlined in Table 10.16.2.

- 10.16.5 The Development Authority or may require that those side and rear yards abutting residential Districts be screened by means of a fence or landscaping, or both.
- 10.16.6 The siting and appearance of all buildings or improvements and the landscaping of the site shall be to the satisfaction of the Development Authority in order that there be general conformity with abutting buildings, and that there be adequate protection afforded to the amenities of the abutting residential District.

10.16.7 Outdoor Storage and Display:

- a) When part of the site is to be used for the temporary outdoor display of goods or products for sale, lease or hire, such display shall be arranged and maintained in a neat and tidy manner, and shall not, in the opinion of the Development Authority;
 - i) Unduly interfere with the amenities of the District; or
 - ii) Materially interfere with or affect the use, enjoyment or value of neighbouring properties.

Table 10.16.2 Site Standards

Regulation	Standard
Site Area:	465.0m ² minimum and 5000m ² maximum
Front Yard (Minimum):	6.0m
	There shall be no parking, loading, storage, or any other similar use permitted within 3.0m of the front yard property line. This 3.0m setback area shall be used as a landscaped buffer area. The front yard setback shall not prohibit the use of a portion of the front yard for such uses as sidewalks or driveways as may be necessary, but shall be landscaped to a standard as required by the Development Authority.
Side Yard (Minimum):	3.0m
	Where the side yard abuts a residential District, the Development Authority may require, at its discretion, up to an additional 2.5m where, in its opinion, the proposed development may affect the abutting residences by reason of noise, traffic, loading, odours, or any other potential interference with the amenities or enjoyment of the abutting residential District.
Rear Yard (Minimum):	3.0m Where the rear yard abuts a residential District, the Development Authority may require, at their discretion, up to an additional 2.5m where, in their opinion, the proposed development may affect the abutting residences by reason of noise, traffic, loading, odours, or any other potential interference with the amenities or enjoyment of the abutting residential District.
Site Coverage (Maximum):	50% for buildings
Floor Area (Maximum):	No single unit shall exceed 190.0m ²
Building Height (Maximum):	6.0m or 1 storey, whichever is greater

10.17 'C-5' MAIN STREET - DOWNTOWN

Purpose

10.17.1 This district is generally intended to maintain and enhance the small town main street character of 50th Street and a portion of 51st Avenue between 51st Street and 49th Street. Buildings will be required to provide pedestrian friendly ground floor treatment to complement the public realm of the main streets in downtown. Small scale boutique retail businesses, restaurants, professional offices and mixed use developments shall be considered in this district.



Uses

10.17.2 Permitted and Discretionary uses for the C-5 Main Street – Downtown District are outlined in Table 10.17.1.

Table 10.17.1 Permitted and Discretionary Uses

Permitted Uses

- Accessory Use
- Apartment, above ground floor only
- Day Care Facility
- Eating and Drinking Establishment
- Government Service
- Hotel
- Park
- Public Utility
- Personal Service Establishment
- Professional, Financial, Office, Health and Business Support Service
- Retail Convenience
- Retail General
- A-Board Sign
- Canopy Sign
- Fascia Sign
- Inflatable Sign
- Projecting Sign

Discretionary Uses

- Accessory Building
- Commercial School
 - Library
- Museum or Gallery
- Parking Lot
- Places of Worship
- Private Club or Lodge
- Recreational Facility, Indoor
- Secondary Suite
- Shopping Centre
- Theatre
- Banner Sign
- Entrance Feature Sign
- Roof Sign
- 10.17.3 Other uses which, in the opinion of the Municipal Planning Commission, are similar to the permitted or discretionary uses and which conform to the general purpose and intent of this district shall be considered a Discretionary Use.

Site Standards

10.17.4 In addition to the Regulations contained in Sections 6 and 7, standards which shall apply to every development in the C-5 District are outlined in Table 10.17.2.

able 10.17.2 Site Standards	
Regulation	Standard
Site Area (Minimum):	500.0m ² for all other uses notwithstanding any other requirements under Section 7.
Site Width (Minimum):	15.0m
Site Depth (Minimum):	33.0m
Front Yard (Minimum):	0.0m
	3.0m (To accommodate ground floor patio or amenity area to serve pedestrians)
Side Yard (Minimum):	0.0m
Rear Yard (Minimum):	0.0m
Site Coverage (Maximum):	100%
Building Height (Maximum):	9.0m or 2 storeys, whichever is greater
	Additional height up to a maximum of 5 storeys may be considered at corner location to the discretion of the Development Authority subject to compliance with parking regulations in Section 8 of this Bylaw.

Urban Design Regulation

- 10.17.5 The design, siting, external finish, architectural appearance of all buildings, including any accessory buildings or structures and signs shall, to the satisfaction of the Development Authority, comply with the "Stone and Wood" theme described in the Whitecourt Vitalization Plan.
- 10.17.6 Building faces fronting Downtown streets shall be at least 20% wood or stone, to the satisfaction of the Development Authority.
- 10.17.7 There shall be general conformity in such matters with respect to abutting buildings and that there may be adequate protection afforded to the amenities of the abutting residential properties.
- 10.17.8 The ground floor shall provide transparent building materials to allow pedestrian interaction. The minimum width of the transparent façade shall be 65% of the parcel frontage or the building frontage, as appropriate.
- 10.17.9 The main building entrance to the building shall be architecturally significant and clearly distinguished from individual retail entrances via use of projections, canopies or similar architectural treatment. The ground floor shall provide multiple retail entrances.

- 10.17.10 The building façades shall provide vertical articulation at regular intervals using methods such as recesses, projections and a variety in colours and textures in order to avoid monotony.
- 10.17.11 Blank façades should be minimized to the satisfaction of the Development Authority.
- 10.17.12 All commercial uses at ground floor shall be at grade and consistent with the level of public sidewalk grade.

Additional Regulations

- 10.17.13 Residential uses at ground floor shall be strictly prohibited.
- 10.17.14 Additional parking for accessory residential suites may not be required if the parking provided for the principal use meets or exceeds the amount that would be required for the residential use alone.
- 10.17.15 No person shall display goods, products, materials or equipment outside of a building except with written permission of the Development Authority.
- 10.17.16 All areas of a site not covered by buildings, parking or vehicular maneuvering areas shall be landscaped to the satisfaction of the Development Authority.
- 10.17.17 Residential suites developed as an accessory to commercial development shall:
 - a) Have an at grade entrance independent of any commercial use;
 - b) With the exception of an entrance, not front onto a public road at ground level;
 - c) Have a minimum floor area of 50m²; and
 - d) Not interfere with the commercial nature of the District.

10.18 (C-6) MIXED USE RESIDENTIAL – DOWNTOWN

Purpose

10.18.1 This district is generally intended to allow medium to high density mixed use residential developments and commercial developments. This district encourages the gradual transformation of single detached residential areas into one of a mixture of medium density residential and office commercial uses.



Uses

10.18.2 Permitted and Discretionary uses for the C-6 Mixed Use Residential – Downtown District are outlined in Table 10.18.1.

Permitted Uses	Discretionary Uses
 Accessory Use Cluster Housing Day Care Facility Home Office Park Public Utility Personal Service Establishment Professional, Financial, Office, Health and Business Support Service Retail - Convenience A-Board Sign Canopy Sign Fascia Sign Projecting Sign 	 Accessory Building Apartment Assisted Living Facility Boarding or Lodging House Eating and Drinking Establishment Family Care Facility Fourplex Home Occupation Laundromat Parking Lot Private Club or Lodge Retail - General Secondary Suite Shopping Centre Town Housing Duplex Banner Sign Entrance Feature Sign Freestanding Sign Off-Site Portable Sign Portable Sign

10.18.1 Other uses which, in the opinion of the Municipal Planning Commission, are similar to the permitted or discretionary uses and which conform to the general purpose and intent of this district shall be considered a Discretionary Use.

Site Standards

10.18.2 In addition to the Regulations contained in Sections 6 and 7, standards which shall apply to every development in the C-6 District are outlined in Table 10.18.2.

Table 10.18.2 Site Standards

Regulation	Standard
Site Area (Minimum):	500.0m ^{2 for} all other uses notwithstanding any other requirements under Part 7.
Site Width (Minimum):	15.0m
Site Depth (Minimum):	33.0m
Front Yard:	3.0m minimum and 6.0m maximum
Side Yard (Minimum):	3.0m
Rear Yard (Minimum):	6.0m
Site Coverage (Maximum):	50% for buildings
Building Height (Maximum):	18.0m or 5 storeys, whichever is greater

Urban Design Regulations

- 10.18.3 The design, siting, external finish, architectural appearance of all buildings, including any accessory buildings or structures and signs shall, to the satisfaction of the Development Authority, comply with the "Stone and Wood" theme described in the Whitecourt Vitalization Plan.
- 10.18.4 Building faces fronting Downtown streets shall be at least 20% wood or stone, to the satisfaction of the Development Authority.
- 10.18.5 The Ground floor with commercial uses shall utilize transparent building materials for the ground floor façade to allow pedestrian interaction. The minimum width of the transparent façade shall be 50% of the building frontage.
- 10.18.6 The main building entrance shall be architecturally significant and clearly distinguished from individual retail entrances via use of projections, canopies or similar architectural treatment.
- 10.18.7 The building façades shall provide vertical articulation at regular intervals using methods such as recesses, projections and a variety in colours/textures in order to avoid monotony.
- 10.18.8 Blank façades should be minimized to the satisfaction of the Development Authority.
- 10.18.9 All commercial uses at ground floor shall be at grade and consistent with the level of public sidewalk grade. Residential uses at ground floor shall be raised by a minimum of 1.0 from the public sidewalk level.
- 10.18.10 Residential uses at ground floor level shall provide frontages on the public street and also provide individual entrances to the public sidewalk.

Additional Regulations

- 10.18.11 Stand-alone residential and commercial buildings, as well as mixed use buildings shall be considered in this district. The design and character of new medium density residential and office commercial uses will be compatible with the existing single detached residential area.
- 10.18.12 While the existing single detached dwellings in this district will be allowed to remain and will also be allowed minor improvements, no new single detached dwellings will be allowed nor will major improvements to existing single detached dwellings be allowed.
- 10.18.13 Additional parking for accessory residential suites may not be required if the parking provided for the principal use meets or exceeds the amount that would be required for the residential use alone.
- 10.18.14 No person shall display goods, products, materials or equipment outside of a building except with written permission of the Development Authority.
- 10.18.15 Surface parking areas shall be located rear of buildings and screened from public roadway to the satisfaction of the Development Authority.
- 10.18.16 All areas of a site not covered by buildings, parking or vehicular maneuvering areas shall be landscaped to the satisfaction of the Development Authority.
- 10.18.17 Residential suites developed as an accessory to commercial development shall:
 - a) Have an at grade entrance independent of any commercial use;
 - b) With the exception of an entrance, not front onto a public road at ground level;
 - c) Have a minimum floor area of 50m²; and
 - d) Not interfere with the commercial nature of the District.

10.19 **'C-7' HILLTOP COMMERCIAL**

Purpose

10.19.1 This district is generally intended to provide for a range of commercial uses to serve the traveling and local public using highways, and the adjacent residential population. Such retail uses shall not pose a negative impact to the downtown core businesses.



Uses

10.19.2 Permitted and Discretionary uses for the C-7 – Hilltop Commercial District are outlined in Table 10.19.1.

Table 10.19.1 Permitted and Discretionary Uses

Permitted Uses	Discretionary Use
 Accessory Use Automotive Vehicle Repair and Service Automotive Vehicle Sales and Rental Eating and Drinking Establishment Gas Bar Hotel Motel Park Public Utility Service Station Travel Information Centre Retail - Convenience A-Board Sign Billboard Sign Canopy Sign Fascia Sign Freestanding Sign Inflatable Sign Portable Sign 	 Accessory Bui Bulk Fuel and Distribution Emergency See Fleet Service Laundromat Manufactured Parking Lot Personal Serv Recreational Fersional Serv Retail - Hilltop Veterinary Clir Wholesale Est Banner Sign Entrance Feat Off-Site Portat
Projecting Sign	

- Projecting Sign
- Roof sign •

s

- ilding
- Chemical Storage and
- ervices Facility
- d Home Sales and Service
- vice Establishment
- Facility, Indoor
- p Commercial
- nic
- tablishment
- ture Sign
- ble Sign
- 10.19.3 Other uses which, in the opinion of the Municipal Planning Commission, are similar to the permitted or discretionary uses and which conform to the general purpose and intent of this district shall be considered a Discretionary Use.

Site Standards

10.19.4 In addition to the Regulations contained in Sections 6 and 7, standards which shall apply to every development in the C-7 District are outlined in Table 10.19.2.

Regulation	Standard
Site Area (Minimum):	Gas Bars and Service Stations: See Section 7.7.
	1000.0m ² for all other uses.
Front Yard (Minimum):	6.0m
	There shall be no parking, loading, storage, or any other similar use permitted within 3.0m of the front yard property line.
Side Yard (Minimum):	3.0m
Rear Yard (Minimum):	6.0m
Site Coverage (Maximum):	50% for buildings
Building Height (Maximum):	15.0m or 4 storeys, whichever is greater

Table 10.19.2 Site Standards

- 10.19.5 All required parking shall be provided on the development site.
- 10.19.6 The number and design of any access provided to a highway from a development or service road shall be to the satisfaction of the Development Authority and Alberta Transportation.
- 10.19.7 Landscaping and Screening:
 - a) All areas of a site not covered by buildings, storage, parking or vehicular maneuvering areas shall be landscaped to the satisfaction of the Development Authority; and
 - b) Fencing shall be provided abutting to all residential or reserve properties, to the satisfaction of the Development Authority.
- 10.19.8 Outdoor Storage and Display:
 - a) There shall be no outside storage of goods, products, materials, or equipment permitted within the front yard setback of this district;
 - b) Outside storage of goods, products, materials, or equipment shall be screened from public thoroughfares to the satisfaction of the Development Authority; and
 - c) When part of the site is to be used for the temporary outdoor display of goods or products for sale, lease or hire, such display shall be arranged and maintained in a neat and tidy manner, and shall not, in the opinion of the Development Authority;
 - i) Unduly interfere with the amenities of the District, or
 - ii) Materially interfere with or affect the use, enjoyment or value of neighbouring properties.
- 10.19.9 The design, siting, external finish, architectural appearance of all buildings, including any accessory buildings or structures and signs shall, to the satisfaction of the Development Authority, comply with the "Stone and Wood" theme described in the Whitecourt Vitalization Plan.
- 10.19.10 Building faces fronting Highway 43 shall be at least 20% wood or stone, to the satisfaction of the Development Authority.

10.20 'M-1' SERVICE INDUSTRIAL

Purpose

10.20.1 This district is generally intended to establish an area of light industrial uses, and those commercial uses, which provide service to industrial uses, where the uses do not cause any objectionable or dangerous conditions beyond the confines of the building and the site, upon which they are located. Storage areas must be screened from the view of the general public beyond the boundary of the site.



10.20.2 Retail or service commercial uses may be allowed in this district if it can be demonstrated to the satisfaction of the Town of Whitecourt that this is the most viable location for business, and that they can co-exist with surrounding industrial uses. Commercial uses, which would be more appropriately located in the C-1 District, shall not be permitted in this district.

Uses

10.20.3 Permitted and Discretionary uses for the M-1 – Service Industrial District are outlined in Table 10.20.1.

Table 10.20.1 Permitted and Discretionary Uses

Permitted Uses

- Accessory Building
- Automotive Vehicle Sales and Rental
- Automotive Vehicle Repair and Service
- Eating and Drinking Establishment
- Contractor, Limited
- Equipment Sales, Rental and Repair
- Fleet Service
- Gas Bar
- Garden Centre
- Industrial Use, General
- Greenhouse
- Mini-Storage Facility
- Moving and Cartage Firm
- Public Utility
- Service Station
- Veterinary Clinic
- Warehouse, Distribution and Storage
- Wholesale Establishment
- A-Board Sign
- Billboard Sign
- Canopy Sign
- Entrance Feature Sign
- Fascia Sign
- Freestanding Sign
- Inflatable Sign
- Off-Site Portable Sign
- Portable Sign
- Projecting Sign
- Roof Sign

Discretionary Uses

- Accessory Use
- Auctioneering Establishment
- Bulk Fuel and Chemical Storage and Distribution
- Commercial School
- Commercial School, Industrial
- Contractor, General
- Corporate Head Office
- Crematorium
- Emergency Services Facility
- Explosives Manufacturing and Storage
- Laundromat
- Manufactured Home Sales and Service
- Oil and Gas Services and Support
- Private Club or Lodge
- Recreational Facility, Indoor
- Recreational Facility, Outdoor
- Salvage Establishment
- Security Suite, associated with a Mini-Storage Facility
- Waste Management
- Banner Sign
- Entrance Feature Sign

TOWN OF WHITECOURT

10.20.4 Other uses which, in the opinion of the Municipal Planning Commission, are similar to the permitted or discretionary uses and which conform to the general purpose and intent of this district shall be considered a Discretionary Use.

Site Standards

10.20.5 In addition to the Regulations contained in Sections 6 and 7, standards which shall apply to every development in the M-1 District are outlined in in Table 10.20.2.

Table 10.20.2 Site Standards

Regulation	Standard
Site Area (Minimum):	1860.0m ²
Site Width (Minimum)	30m
Front Yard (Minimum):	6.0m No area for parking, loading or storage, or any other like purpose shall be permitted within 6.0m of the front yard abutting the road right-of-way.
Side Yard (Minimum):	3.0m5.0m required on one side where vehicle access is limited to the front of the site.
Rear Yard (Minimum):	5.0m
Site Coverage (Maximum):	60% for buildings
Building Height (Maximum):	At the discretion of the Development Authority

- 10.20.6 No building or structure shall be sited closer than 3.0m from the boundary of any easement or right-ofway containing a utility.
- 10.20.7 Each separate use or lot shall have not more than two access ways or approach roads to any street or roadway, and shall be laid out having regard to continuity of traffic flow, the safety of vehicles and avoidance of dangerous intersections to the satisfaction of the Development Authority.
- 10.20.8 Appearance:
 - a) All buildings shall be of a design, that is to the satisfaction of the Development Authority; and
 - b) Front yards shall be landscaped in accordance with the plans approved by the Development Authority. The entire site and all buildings shall be maintained in a neat and tidy manner, including the trimming and upkeep of landscaped areas and the removal of debris and unsightly objects.
- 10.20.9 Storage:

- a) Outdoor storage shall be permitted only when accessory to an approved principal use; and
- b) An approved storage area shall be screened to the height considered necessary by the Development Authority to screen the storage of materials.
- 10.20.10 Notwithstanding the requirements of Section 6.8, a fence not exceeding 1.0m in height shall be provided that bounds that portion of the site that extends from the front lot line to the front yard setback line of the property. A fence not exceeding 2.0m in height shall be provided for the balance of the site.
- 10.20.11 Notwithstanding the minimum yard requirements of in Table 10.20.2, the minimum front, side and rear requirements for a proposed Explosives Manufacturing and Storage use from all property lines, and all inhabited buildings within the same property, shall be per the Natural Resources of Canada (NRC) requirements under Section 4.5 of the Guidelines for Jet Perforating Gun Assembly Facilities. Where lesser setbacks are proposed, the applicant shall provide written documentation of NRC's acceptance of lesser setbacks for the proposed facility as part of the Development Permit application.

10.21 'M-2' HEAVY INDUSTRIAL

Purpose

10.21.1 This district is generally intended to establish an area for industrial uses, which do not cause any objectionable or dangerous conditions beyond the boundary of the district wherein the site is located. Uses permitted in this district include those which are not permitted in other industrial districts. This district will be applied in area where there will be no adverse effects upon other land use districts. Adequate industrial roads must service this district.



Uses

- 10.21.2 Permitted and Discretionary uses for the M-2 Heavy Industrial District are outlined in Table 10.21.1.
- 10.21.3 Other uses which, in the opinion of the Municipal Planning Commission, are similar to the permitted or discretionary uses and which conform to the general purpose and intent of this district shall be considered a Discretionary Use.

Site Standards

10.21.4 In addition to the Regulations contained in Sections 6 and 7, standards which shall apply to every development in the M-2 District are outlined in Table 10.21.2.

- 10.21.5 No building or structure shall be sited closer than 3.0m from the boundary of any easement or right-ofway containing a utility.
- 10.21.6 Each separate use or lot shall have not more than two access ways or approach roads to any street or roadway, and shall be laid out having regard to continuity of traffic flow, the safety of vehicles and avoidance of dangerous intersections to the satisfaction of the Development Authority.
- 10.21.7 Appearance:
 - a) All buildings shall be of a design that is to the satisfaction of the Development Authority; and
 - b) The entire site and all buildings shall be maintained in a neat and tidy manner, including the trimming and upkeep of landscaped areas and the removal of debris and unsightly objects.
- 10.21.8 Notwithstanding the requirements of Section 6.8, a fence not exceeding 1.0m in height shall be provided that bounds that portion of the site that extends from the front lot line to the front yard setback line of the property. A fence not exceeding 2.0m in height shall be provided for the balance of the site.

Table 10.21.1 Permitted and Discretionary Uses

Permitted Uses

- Accessory Building
- Bulk Fuel and Chemical Storage and Distribution
- Car Wash Establishment
- Contractor, General
- Contractor, Limited
- Eating and Drinking Establishment
- Gas Bars
- Heavy Equipment Sales, Rental and Repair
- Industrial Use, Heavy
- Mini-Storage Facility
- Natural Resource Development
- Oil and Gas Services and Support
- Public Utility
- Power Generation Facility
- Salvage Establishment
- Service Station
- A-Board Sign
- Billboard Sign
- Canopy Sign
- Entrance Feature Sign
- Fascia Sign
- Freestanding Sign
- Inflatable Sign
- Off-Site Portable Sign
- Portable Sign
- Projecting Sign
- Roof Sign

Discretionary Uses

- Accessory Use
- Automotive Vehicle Repair and Service
- Corporate Head Office
- Explosives Manufacturing and Storage
- Garden Centre
- Industrial Use, General
- Moving and Cartage Firm
- Veterinary Clinic
- Waste Management
- Wholesale Establishment
- Banner Signs
- Entrance Feature Sign

TOWN OF WHITECOURT

Table 10.21.2 Site Standards

Regulation	Standard
Site Area (Minimum):	1860.0m ²
Site Width (Minimum)	30m
Front Yard (Minimum):	6.0m No area for parking, loading or storage, or any other like purpose shall be permitted within 6.0m of the front yard abutting the road right-of-way.
Side Yard (Minimum):	3.0m 5.0m required on one side where vehicle access is limited to the front of the site.
Rear Yard (Minimum):	5.0m
Site Coverage (Maximum):	60% for buildings
Building Height (Maximum):	At the discretion of the Development Authority

10.22 'M-3' BUSINESS INDUSTRIAL

Purpose

10.22.1 The purpose of this district is to establish an area of high quality, light industrial developments and a limited range of commercial uses which provide service to industrial uses. Developments shall not create a nuisance factor outside an enclosed building, and operate in such a manner that commercial uses are limited or accessory to a principal use. Loading, service, and storage areas must be screened from the view of the general public beyond the boundary of the site. This district is intended for sites located on the periphery of industrial areas or abutting arterial or major collector roadways within industrial areas.



Uses

10.22.2 Permitted and Discretionary uses for the M-3 – Business Industrial District are outlined in Table 10.22.1.

Table 10.22.1 Permitted and Discretionary Uses

Permitted Uses

- Auctioneering Establishment
- Contractor, General (provided that all equipment and goods are contained within an enclosed building)
- Contractor, Limited
- Corporate Head Office
- Emergency Services Facility
- Equipment Sales, Rental and Repair
- Fleet Service
- Industrial Support Offices
- Public Utility
- Wholesale Establishment
- A-Board Sign
- Billboard Sign
- Canopy Sign
- Entrance Feature Sign
- Fascia Sign
- Freestanding Sign
- Inflatable Sign
- Off-Site Portable Sign
- Portable Sign
- Projecting Sign
- Roof Sign

Discretionary Uses

- Accessory Building
- Accessory Use
- Automotive Vehicle Sales and Rental
- Automotive Vehicle Repair and Service
- Bulk Fuel and Chemical Storage and Distribution
- Car Wash Establishment
- Commercial School
- Eating and Drinking Establishment
- Gas Bar
- Greenhouse
- Industrial Use, General
- Mini-Storage Facility
- Oil and Gas Services and Support
- Private Club or Lodge
- Recreational Facility, Indoor
- Security Suite, associated with a Mini-Storage Facility
- Service Station
- Veterinary Clinic
- Banner Sign
- Entrance Feature Sign
- Funeral Home Bylaw 1506-8 July 20, 2020

TOWN OF WHITECOURT

10.22.3 Other uses which, in the opinion of the Municipal Planning Commission, are similar to the permitted or discretionary uses and which conform to the general purpose and intent of this district shall be considered a Discretionary Use.

Site Standards

10.22.4 In addition to the Regulations contained in Sections 6 and 7, standards which shall apply to every development in the M-3 District are outlined in Table 10.22.2.

Table 10.22.2 Site Standards

Regulation	Standard
Site Area (Minimum):	2000.0m ²
Site Width (Minimum)	25m
Front Yard (Minimum):	6.0m No area for parking, loading or storage, or any other like purpose shall be permitted within 6.0m of the front yard abutting the road right-of-way.
Side Yard (Minimum):	3.0m 5.0m required on one side where vehicle access is limited to the front of the site.
Rear Yard (Minimum):	5.0m
Site Coverage (Maximum):	60% for buildings
Building Height (Maximum):	The maximum Height shall not exceed 12.0m, nor three Storeys, except that the Development Authority may grant a variance to permit a greater height for a building housing a general industrial use up to a maximum of 14.0m, where this is required to facilitate the industrial development of the Use involved.

- 10.22.5 No parking, loading, storage, trash collection, outdoor service or display area shall be permitted within a required front yard.
- 10.22.6 No building or structure shall be sited closer than 3.0m from the boundary of any easement or right-ofway containing a utility.
- 10.22.7 Each separate use or lot shall have not more than two access ways or approach roads to any street or roadway, and shall be laid out having regard to continuity of traffic flow, the safety of vehicles and avoidance of dangerous intersections to the satisfaction of the Development Authority.
- 10.22.8 Appearance:

- All buildings shall include design techniques, which include but are not limited to, the use of sloped roofs, variations in building setbacks and articulation of building façades in order to minimize the perception of building massing when viewed from abutting roadways, to the satisfaction of the Development Authority;
- b) Front yards shall be landscaped in accordance with the plans approved by the Development Authority. The entire site and all buildings shall be maintained in a neat and tidy manner including the maintenance of landscaped areas and the removal of debris and unsightly objects; and
- c) Notwithstanding the requirements of Section 6.8, a fence not exceeding 1.0m in height shall be provided that bounds that portion of the site that extends from the front lot line to the front yard setback line of the property. A fence not exceeding 2.0m in height shall be provided for the balance of the site.

10.22.9 Storage:

- a) All goods and equipment shall be stored and displayed within an enclosed building, except when accessory to a permitted principal use; and
- b) An approved storage area shall be screened to the height considered necessary by the Development Authority to screen the storage of materials.

10.22A 'M-4' HIGHWAY INDUSTRIAL

Bylaw 1506-12 11/28/22

Purpose

10.22A.1 The purpose of this district is to establish an area of high quality, light industrial uses and a limited range of commercial uses which provide service to industrial uses or to the travelling public using the highway. These uses shall not cause any objectionable or dangerous conditions beyond the confines of the building and the site upon which they are located and all storage shall be screened to the satisfaction of the Development Authority.



10.22A.2 Retail or commercial uses may be allowed in this district if it can be demonstrated to the satisfaction of the Development Authority that the business can co-exist with surrounding industrial uses, and that the business will not detract from the downtown core. Commercial use which would be more appropriately located in the C-1 or C-5 Districts, shall not be permitted in this district.

Uses

10.22A.3 Permitted and Discretionary uses for the M-4 – Highway Industrial District are outlined in Table 10.22A.1.

Table 10.22A.1 Permitted and Discretionary Uses

Permitted Uses	Discretionary Uses
 Accessory Use Automotive Vehicle Repair and Service Automotive Vehicle Sales and Rental Car Wash Establishment Contractor Limited Corporate Head Office Eating and Drinking Establishment Emergency Services Facility Equipment Sales, Rental and Repair Fleet Service Gas Bar Moving and Cartage Firm Park Public Utility Service Station Travel Information Centre Warehouse, Distribution and Storage Wholesale Establishment 	 Accessory Building Bulk Fuel and Chemical Storage and Distribution Contractor, General (provided that all equipment and goods are contained within an enclosed building) Commercial School Commercial School, Industrial Garden Centre Hospital Industrial Support Industrial Use, General Laundromat Museum or Gallery Manufactured Home Sales and Service Parking Lot Recreational Facility, Indoor Recreational Facility, Outdoor
 A-Board Sign Billboard Sign Canopy Sign Fascia Sign Freestanding Sign On-Site Portable Sign Projecting Sign 	 Retail - General (Max 190m² of Public Access, Sales and Display Area) Veterinary Clinic Banner Sign Entrance Feature Sign Inflatable Sign Off-site Portable Sign Deef Sign

• Roof Sign

10.22A.4 Other uses which, in the opinion of the Municipal Planning Commission, are similar to the permitted or discretionary uses and which conform to the general purpose and intent of this district shall be considered a Discretionary Use.

Site Standards

10.22A.5 In addition to the regulations outlined in Sections 6 and 7, the standards outlined in Table 10.22A.2 shall apply to all development in the M-4 District.

Regulation	Standard
Site Area (Minimum):	Gas Bars and Service Stations: See Section 7.6.
	1000.0m ² for all other uses.
Front Yard (Minimum):	6.0m
	There shall be no parking, loading, storage, or any other similar use permitted within 6.0m of the front yard property line.
Side Yard (Minimum):	3.0m
Rear Yard (Minimum):	6.0m
Site Coverage (Maximum):	60% for buildings
Building Height (Maximum):	At the discretion of the Development Authority.

Additional Requirements

- 10.22A.6 All required parking shall be provided on the development site.
- 10.22A.7 The number and design of any access provided to a highway from a development or service road shall be to the satisfaction of the Development Authority and Alberta Transportation.
- 10.22A.8 Landscaping and Appearance:
 - a) All areas of a site not covered by buildings, storage, parking or vehicular maneuvering areas shall be landscaped to the satisfaction of the Development Authority; and
 - b) The entire site and all buildings shall be maintained in a neat and tidy manner, including the trimming and upkeep of landscaped areas and the removal of debris and unsightly objects.

10.22A.9 Outdoor Storage and Display:

a) There shall be no outside storage of goods, products, materials, or equipment permitted within the front yard setback of this district;

- b) Outside storage of goods, products, materials, or equipment shall be screened from public thoroughfares to the satisfaction of the Development Authority; and
- c) When part of the site is to be used for the temporary outdoor display of goods or products for sale, lease or hire, such display shall be arranged and maintained in a neat and tidy manner, and shall not, in the opinion of the Development Authority;
 - i) Unduly interfere with the amenities of the District; or
 - ii) Materially interfere with or affect the use, enjoyment or value of neighbouring properties.
- 10.22A.10 The design, siting, external finish, architectural appearance of all buildings, including any accessory buildings or structures and signs shall be of a design that is to the satisfaction of the Development Authority and that complies with the "Stone and Wood" theme described in the Whitecourt Vitalization Plan.
- 10.22A.11 Building faces fronting Highway 43 shall be at least 20% wood or stone, to the satisfaction of the Development Authority.
- 10.22A.12 No building or structure shall be sited closer than 3.0m from the boundary of any easement or right-ofway containing a utility.
- 10.22A.13 Each separate use or lot shall have not more than two access ways or approach roads to any street or roadway, and shall be laid out having regard to continuity of traffic flow, the safety of vehicles and avoidance of dangerous intersections to the satisfaction of the Development Authority.
- 10.22A.14 A fence not exceeding 1.0m in height shall be provided that bounds that portion of the site that extends from the front lot line to the front yard setback line of the property. A fence not exceeding 2.0m in height shall be provided for the balance of the site.

Bylaw 1506-12 11/28/22

10.23 'P-1' PARKS AND RECREATION

Purpose

10.23.1 This district is generally intended to establish an area for the use and development of public parks to meet the active or passive recreational and leisure pursuits at the local, neighbourhood, municipal and district level.

Uses

10.23.2 Permitted and Discretionary uses for the P-1 Parks and Recreation District are outlined in Table 10.23.1.

Table 10.23.1 Permitted and Discretionary Uses

Permitted Uses

- Accessory Buildings
- Park
- Public Utility
- Recreational Facility, Indoor
- Recreational Facility, Outdoor
- A-Board Sign
- Canopy Sign
- Fascia Sign
- Freestanding Sign
- Projecting Sign

Discretionary Uses

- Accessory Use
- Eating and Drinking Establishment
- Travel Information Centre
- Banner Sign
- Entrance Feature Sign
- Off-Site Portable Sign
- Zoo
- 10.23.3 Other uses which, in the opinion of the Municipal Planning Commission, are similar to the permitted or discretionary uses and which conform to the general purpose and intent of this district shall be considered a Discretionary Use.

Site Standards

- 10.23.4 In addition to the regulations outlined in Sections 6 and 7, the following standards shall apply to all development in the P-1 District:
 - a) All site and development regulations shall be at the discretion of the Development Authority; and
 - b) The design, siting, landscaping, screening and buffering shall be considered in order to minimize and compensate for any objectionable aspects or potential incompatibility with development in abutting Districts and land uses.



10.24 'UD-F' FUTURE URBAN DEVELOPMENT

Purpose

10.24.1 This district is intended to reserve those areas of the Town of Whitecourt which are rural in character or land use for urban development until such time as a subdivision plan has been accepted in principle or approved for other specific uses not permitted in this district. The reclassification of land to other land use districts will normally occur prior to the acceptance of an Area Structure Plan where one is required by Council, and subsequent to the approval of subdivisions proposed.

Uses

10.24.2 Permitted and Discretionary uses for the UD-F – Future Urban Development District are outlined in Table 10.24.1.

Table 10.24.1 Permitted and Discretionary Uses

Permitted Uses

- Existing Single Detached Dwellings prior to the adoption of this Bylaw
- Agriculture, General
- A-Board Sign
- Canopy Sign
- Fascia Sign
- Freestanding Sign
- Projecting Sign

Discretionary Uses

- Accessory Building
- Animal Breeding and Boarding
- Greenhouse
- Natural Resource Development
- Park
- Temporary Use
- Temporary Building
- Banner Sign
- Billboard Sign
- Roof Sign
- 10.24.3 Other uses which, in the opinion of the Municipal Planning Commission, are similar to the permitted or discretionary uses and which conform to the general purpose and intent of this district shall be considered a Discretionary Use.

Site Standards

10.24.4 In addition to the Regulations contained in Sections 6 and 7, standards which shall apply to every development in the UD-F District are outlined in Table 10.24.2.

Table 10.24.2 Site Standards

Regulation	Standard
Site Area (Minimum):	4.0 ha
Front Yard (Minimum):	At the discretion of the Development Authority
Side Yard (Minimum):	At the discretion of the Development Authority
Rear Yard (Minimum):	At the discretion of the Development Authority
Building Height (Maximum):	At the discretion of the Development Authority

Additional Requirements

- 10.24.5 Water supply and sewage disposal shall be provided in accordance with the Public Health Act regulations.
- 10.24.6 With regard to temporary uses and buildings, the Development Authority:
 - a) Shall only consider such uses or buildings if they will not prejudice the possibility of conveniently and economically replotting or developing the area in the future; and
 - b) May specify the length of time a use or building is permitted in this district having regard to the servicing, and future residential development of the subject land.
- 10.24.7 General Development Regulations for Existing Single Detached Dwellings:
 - a) An existing single detached dwelling may be enlarged, added to, or structurally altered as the Development Authority considers necessary for the routine maintenance of the building, however, it shall not be rebuilt or renovated to more than 25% of the value of the building or enlarged by more than 10% of the floor area of the building; and
 - b) If an existing single detached dwelling is damaged or destroyed by fire, flood, or other natural cause, the building may be repaired or rebuilt in a size and fashion similar to that destroyed. Any changes in municipal or provincial standards (flood protection, plumbing and utilities, etc.) shall be addressed in the replacement dwelling.

10.25 'U-S' URBAN SERVICES

Purpose

10.25.1 This district is generally intended to establish an area for the development of publicly or privately owned institutions or community services.



Uses

- 10.25.2 Permitted and Discretionary uses for the U-S Urban Services District are outlined in Table 10.25.1.
- 10.25.3 Other uses which, in the opinion of the Municipal Planning Commission, are similar to the permitted or discretionary uses and which conform to the general purpose and intent of this district shall be considered a Discretionary Use.

Site Standards

- 10.25.4 In addition to the regulations outlined in Sections 6 and 7, the following standards shall apply to all development in the U-S District:
 - a) All site and development regulations shall be at the discretion of the Development Authority; and
 - b) The design, siting, landscaping, screening and buffering shall be considered in order to minimize and compensate for any objectionable aspects or potential incompatibility with development in abutting Districts and land uses.

Table 10.25.1 Permitted and Discretionary Uses

Permitted Uses

- Accessory Building
- Accessory Use
- Assisted Living Facility
- Campground
- Cemeteries
- Emergency Services Facility
- Extensive Recreation
- Government Service
- Hospital
- Library
- Museum or Gallery
- Park
- Places of Worship
- Public Utility
- Recreational Facility, Indoor
- Recreational Facility, Outdoor
- School
- A-Board Sign
- Canopy Sign
- Fascia Sign
- Freestanding Sign
- Portable Sign
- Projecting Sign
- Roof Sign

Discretionary Uses

- Private Club or Lodge
- Day Care Facility
- Family Care Facility
- Eating and Drinking Establishment
- Quasi-Public Use
- Waste Management
- Banner Sign
- Billboard Sign
- Entrance Feature Sign
- Off-Site Portable Sign

10.26 'D-C' DIRECT CONTROL

Purpose

10.26.1 To enable land use and development to occur in zones of unique character or circumstance. Interim uses and development may be allowed if they do not preclude or significantly increase cost for development, conversion, or redevelopment in terms of the existing and future urban infrastructure. Proposed developments are subject to the regulations presented below and such rules with respect to land generally or specifically as the Council may make from time to time, and as described within policies of the Municipal Development Plan. All proposals will be reviewed and decided upon by the Development Authority based on guidelines provided by Council.

Development Regulations

- 10.26.2 All site regulations shall be approved by Council.
- 10.26.3 The design, siting, landscaping, scenery and buffering shall minimize and compensate for any objectionable aspects or potential incompatibility with development in the District or abutting Districts.
- 10.26.4 In evaluating a proposed land use or a development, the Development Authority shall have regard for, but not be limited to:
 - a) Existing use of the land;
 - b) Uses, regulations and development criteria specified in the land use District superseded by this district;
 - c) The General and Special Regulations as contained in this Bylaw;
 - d) The Land Use Regulations of abutting Land Use Districts; and
 - e) Shall conform to the Act, Subdivision Regulations and any Statutory Plan in effect.

Rezoning Application Information Requirements

- 10.26.5 The Development Authority may require the applicant to submit any or all of the following for the purpose of relating any proposal to the growth of Whitecourt:
 - a) An explanation of the intent of the project;
 - A draft site-specific direct control district including purpose, permitted uses, development regulations, design regulations and any drawings related to the development scheme as described in subsection e);
 - c) The features of the project, which make it desirable to the general public and Whitecourt which is to include an elevation of how the project may contribute to the present and projected needs of the Town of Whitecourt as a whole;
 - d) An economic analysis of the proposal's anticipated impact on the local community and the Town of Whitecourt, and

- e) A detailed proposal containing the following information:
 - i) Site plan, including location of all proposed buildings, detailed floor plan at the discretion of the Development Authority;
 - ii) Elevation and architectural treatment of all buildings and associated structures;
 - iii) Proposed servicing scheme and its relationship to Whitecourt's existing and/or proposed servicing plans;
 - iv) All yard setbacks, site coverage, site areas, floor areas, sizes of lots, number of parking stalls;
 - v) Anticipated scheduling and sequence of development;
 - vi) Mechanisms by which conformance to the proposal will be ensured, such as normally achieved through a combination of caveats, easements, service agreements and performance bonds; and
 - vii) Such additional requirements as are deemed necessary having regard to the nature of the proposed development and the surrounding use which may be affected;
- 10.26.6 Council may request an applicant to prepare a detailed submission, as outlined above.
- 10.26.7 Approval of Rezoning Application:
 - a) Prior to considering the Direct Control application for second reading, Council shall hold a public hearing in accordance with the Act;
 - b) The notice of a public hearing shall be provided in accordance with the procedure outlined in Section 3.7 of this Bylaw;
 - c) Each approved application shall be assigned a site-specific Direct Control District Number and listed within the text of this Bylaw along with the uses and regulations approved for the site; and
 - d) The Land Use Bylaw Map shall be updated to show the approved Direct Control District labelled with the assigned Direct Control District Number.
- 10.26.8 The rezoning approval issued pursuant to this Section may not be appealed and the Council Decision is final.
- 10.26.9 The development permit issued by the Development Authority (based on the Direct Control approval) may be appealed to the Subdivision and Development Appeal Board under the provisions of Section 4.1.1.

'D-C1' DIRECT CONTROL-1 10.26A THE MEADOWS MANUFACTURED HOME PARK

Bylaw 1506-3 12/19/16

Purpose

10.26A.1 This district is generally intended to provide for manufactured home communities, in which the individual lots or sites are provided on a leased, rental, or condominium basis. The district will be applied in those areas where there will be no negative impact on abutting existing land uses. New parks, which are developed, shall be serviced by town water and sewer services in the park area. The district accommodates the provision of common laundry facilities, common storage areas, park office, additions to manufactured homes, and a park office.

Uses

10.26A.2 Permitted and Discretionary Uses for 'D-C1' District are outlined in Table 10.26A.1

Table 10.26A.1 Permitted and Discretionary Uses

Permitted Uses	Discretionary Uses	
Accessory BuildingHome OfficePark	Accessory UseDay Care FacilityFamily Care Facility	
 Manufactured Home, 62.0m² or greater Manufactured Home Park Storage Area Private Swimming Pool 	 Home Occupation Manufactured Home, less than 62.0m² Places of Worship 	

Social Centre .

- - Public Utility, not containing an office •
 - Entrance Feature Sign •
 - Fascia Sign
- 10.26A.3 The Municipal Planning Commission is given the authority to make decisions on Discretionary Uses within the D-C1 District.

Site Standards

- 10.26A.4 In addition to the Regulations contained in Sections 6 and 7, standards which shall apply to every development in the D-C1 District are outlined in Table 10.26A.2.
- 10.26A.5 Accessory buildings greater than 10m² adjacent to the pond must be located a minimum of 2.2m from the rear property line, with the exception of Unit 11, Plan 132-2740 which must be set back a minimum of 3.8m from the rear property line.

Table 10.26A.2 Site Standards

Regulation	Standard
Manufactured Home Park Site Area	2.0 ha minimum and 10.0 ha maximum
Site Area (Minimum):	372m ² for single wide manufactured home
	437m ² for double wide manufactured home
	The boundaries of each site shall be clearly marked by permanent markers.
Site Width (Minimum):	12.5m for single wide manufactured home
	14.5m for double wide manufactured home
Site Depth (Minimum):	31.0m for single wide or double wide manufactured home
Front Yard (Minimum):	3.0m to abutting lot line from a lot abutting a street or public space.
Side Yard (Minimum):	5.0m between manufactured homes, or 3m between Manufactured Homes manufactured after 1981, where fire hydrants have been installed to Whitecourt standards.
	Manufactured homes may be placed on a zero lot line provided there is 5.0m to the abutting lot line from either one of the long sides containing the main entrance door. No side yard is required from the opposite side yard.
	3.0m for units having a date of manufacture after 1981 and where fire hydrants have been installed to Whitecourt standards.
Rear Yard (Minimum):	4.1m for all units with the exception of Unit 11, Plan 132-2740 which shall have a rear yard setback of 6.1m.
	6.0m where a manufactured home backs onto a public street or thoroughfare.
Site Coverage (Maximum):	45% of a manufactured home unit site.
Floor Area (Minimum):	62.0m ²
Separation Distance (Minimum):	No part of a manufactured home or enclosed addition manufactured before 1982 shall be located within 5.0m of another Manufactured home or its attachments.
	No part of a manufactured home or enclosed addition manufactured after 1981 shall be located within 3.0m of another manufactured home or its attachments.

Additional Regulations

10.26A.6 Unless otherwise agreed upon the manufactured home park shall be responsible for all internal:

- xii) storm sewers, ditches;
- xiii) sanitary sewers, water, power and gas services;
- xiv) roadways, sidewalks, walkways, curbs and easements;
- xv) snow clearance;
- xvi) garbage collection;
- xvii) parks, playgrounds and buffers;

- xviii) street lighting;
- xix) architectural controls; and
- xx) any other service deemed necessary by Council;

10.26A.7 Development Requirements:

- e) Each manufactured home within The Meadows Manufactured Home Park shall have CSA certification or the equivalent to the satisfaction of the Development Authority. Proof of this shall be submitted with the application, and include year of construction and serial number;
- f) Utilities shall be underground and roads shall be paved to Town of Whitecourt standards;
- g) Manufactured homes and all community facilities in The Meadows Manufactured Home Park should be connected by safe, convenient, hard-surfaced pedestrian walkways, which shall be at least 1.0m in width; and
- h) Two separate means of access shall be provided. In manufactured home parks under one hundred sites, this may be in the form of a boulevard road with a central dividing strip so that in the event of blockage on one side, the other side is available for two-way emergency traffic.
- 10.26A.8 A separate lighted storage area of 14.0m² per manufactured home lot shall be provided for the storage of seasonal recreational equipment and other equipment not capable of being stored on the manufactured home lot. Such storage areas shall be enclosed and screened by trees, landscape features, fencing, or a combination thereof.

10.26A.9 Parking and Loading:

- i) Two parking stalls shall be provided for each manufactured home lot. One of the 2 stalls shall be permitted to be designed to accommodate small vehicle parking provided that:
 - xxi) The small vehicle stall shall be no less than 3m x 4.5m, and;

xxii) No vehicle shall overhang the curb or sidewalk, and;

xxiii)Vehicle parking shall not impede sight lines.

- j) In addition to the requirement under Subsection (a), one stall for every five manufactured home lots shall be provided in the manufactured home park for common guest parking.
- 10.26A.10 A minimum of 10% of the gross manufactured home park area shall be set aside for common amenity area, and no portion of any manufactured home lot shall be included in this open space.

10.26A.11 Appearance:

- All accessory buildings and structures such as ground level decks, porches, additions, skirting and storage facilities shall be factory pre-fabricated units, or of a quality equivalent thereof, so that the appearance, design and construction will complement the manufactured home;
- Each application for a manufactured home park shall be accompanied by a landscaping and development plan to the satisfaction of the Development Authority;
- m) Dwellings shall be finished from the floor elevation to the ground level within 30 days of being sited on a lot. All finish materials shall either be parged, factory fabricated or of equivalent

quality, and be pre-finished or painted so that the design and construction complements the dwelling ; and

n) All areas of a manufactured home park not developed or occupied by park, roads, walkways, driveways, parking, buildings or other developed facilities, shall be grassed and landscaped by the developer or owner of the manufactured home park.

10.26A.12 Internal Roads:

- o) Roads shall be provided in the manufactured home park to allow access to individual manufactured home stands as well as other facilities where access is required;
- p) These roads shall be privately owned and maintained and form part of the common area;
- q) The street system shall be designed to be compatible with existing municipal street and public utility systems;
- r) The street system shall provide convenient circulation by the use of local roads and properly located collector roads within the manufactured home park. Dead end roads shall be discouraged, however, where design alternatives are not available, a minimum of 16.8m radius for turnabouts shall be provided;
- s) All internal roads within the manufactured home park shall be paved as per municipal design standards; and
- t) A minimum right-of-way of 12.0m is required for all roads within the development.

10.26A.13 Road Size Requirements:

- All entrance roads and collector roads with guest parking on both sides shall have a minimum of 10.8m width of finished surface. The need for collector roads, as well as the dimensions of such roads, is to be established at the discretion of the development approval authority. Sidewalks are to be provided running parallel to entrance streets and within the right-of-way;
- b) Collector roads with no parking 7.2m finished surface minimum;
- c) Minor roads with no parking 6.0m finished surface minimum; and
- d) The guide for variations in patterns is as follows:
 - i) 3.6m moving lane collector;
 - ii) 3.0m moving lane minor roads; and
 - iii) 1.8m main lane for parallel guest parking.
- 10.26A.14 All roads shall be identified with street names.

TOWN OF WHITECOURT

10.26A.15 Formal site planning should be designed to meet the conditions of each individual site. The existing topography, vegetation and drainage should be considered in the design of the park and with a view to maintaining the natural environment where possible. Attempts should be made to maintain as much of the existing natural vegetation, trees in particular, as possible. Under no conditions should a manufactured home development be built in a low-lying poorly drained area. The site plan and subsequent improvements required should provide facilities and amenities appropriate to the needs of the occupants. The site plan must also provide for adequate means of protection for the manufactured home park occupants from offensive developments by means of screening and spacing. All landscaping and screening of the boundaries of the manufactured home park shall be to the complete satisfaction of the Development Authority.

Bylaw 1506-3 12/19/16

10.27 'EC' ENVIRONMENTAL CONSTRAINTS OVERLAY

Purpose

10.27.1 This overlay district identifies land subject to specific environmental constraints such as those provided for in Section 6.9 of this Bylaw.



Development Regulations

- 10.27.2 This is an overlay district, where all the development regulations of the principal designation apply in addition to the following:
 - a) All development permit applications for proposed buildings or structures must include a geotechnical study prepared by a professional engineer;
 - b) All regulations of Section 6.9 shall be met, to the satisfaction of the Development Authority;
 - c) The Development Authority may refer the application to by Alberta Environment and Sustainable Resource Development for comment; and
 - d) The Development Authority may establish additional requirements as necessary to ensure public safety and mitigate environmental impacts.

TOWN OF WHITECOURT

10.28 'DPO' DOWNTOWN PARKING OVERLAY DISTRICT

Bylaw 1506-4 09/25/17

Purpose

10.28.1 This overlay district encompasses the Downtown "Core" area in which businesses and property owners are responsible to determine their own on-site parking requirements and ensure their parking needs are addressed. *Amended* 2021, *Bylaw* 1506-9.

Uses

- 10.28.2 Provision of on-site public parking is not required in this district and there shall be no minimum offstreet parking requirements for any use within this area. *Amended 2021, Bylaw 1506-9.*
- 10.28.3 The Municipal Planning Commission is given the authority to make decisions in regards to variances on employee parking requirements within the DPO District.

Development Regulations

This is an overlay district, where all the development regulations of the principal designations including all pertinent provisions and regulations of the Land Use Bylaw apply; as well as the following: Amended 2021, Bylaw 1506-9.

- 10.28.4 Section 8.4.2, Table 8.4.1, Section 8.5.1, and Section 8.5.2 do not apply to any uses in this District. Amended 2021, Bylaw 1506-9.
- 10.28.5 Deleted, 2021 Bylaw 1506-9.

Additional Regulations

- 10.28.6 Deleted, 2021 Bylaw 1506-9.
- 10.28.7 Deleted, 2021 Bylaw 1506-9.
- 10.28.8 The design of any on-site parking areas shall conform to Sections 8.2, 8.3, 8.6, 8.7, 8.8, 8.9, and 8.10, but can be altered where the Development Authority considers that the situation warrants variance of the standard design. *Amended 2021, Bylaw 1506-9.*
- 10.28.9 Deleted, 2021 Bylaw 1506-9.

Bylaw 1506-4 09/25/17

11 ADOPTION AND REPEAL

11.1 REPEAL OF EXISTING CONTROLS

11.1.1 The Town of Whitecourt Land Use Bylaw No. 1429 and amendments thereto are hereby rescinded.

11.2 DATE OF COMMENCEMENT

11.2.1 This Bylaw comes into force and takes effect on September 29, 2015.